

---

# QSRlib Documentation

*Release 0.4.0*

**STRANDS**

**Sep 01, 2017**



---

# Contents

---

<b>1</b>	<b>Get Started</b>	<b>3</b>
<b>2</b>	<b>QSRs</b>	<b>5</b>
2.1	Qualitative Distance Calculus . . . . .	5
2.2	Probabilistic Qualitative Distance Calculus . . . . .	5
2.3	Cardinal Directions . . . . .	6
2.4	Moving or Stationary . . . . .	7
2.5	Minimal Working Example . . . . .	7
2.6	Qualitative Trajectory Calculus <i>b</i> . . . . .	9
2.7	Qualitative Trajectory Calculus <i>c</i> . . . . .	9
2.8	Qualitative Trajectory Calculus <i>bc</i> . . . . .	9
2.9	Rectangle Algebra . . . . .	9
2.10	Region Connection Calculus 2 . . . . .	10
2.11	Region Connection Calculus 4 . . . . .	13
2.12	Region Connection Calculus 5 . . . . .	15
2.13	Region Connection Calculus 8 . . . . .	17
2.14	Ternary Point Configuration Calculus . . . . .	19
2.15	Special Topics . . . . .	20
2.16	References . . . . .	26
<b>3</b>	<b>Installation</b>	<b>27</b>
3.1	Dependencies . . . . .	27
3.2	Install as . . . . .	27
3.3	Verify installation . . . . .	28
<b>4</b>	<b>For users</b>	<b>31</b>
4.1	Minimal Working Example . . . . .	31
4.2	Advanced Topics . . . . .	35
<b>5</b>	<b>For developers</b>	<b>39</b>
5.1	Howto: New QSRs . . . . .	39
5.2	Advanced Topics . . . . .	41
5.3	Software Architecture . . . . .	41
<b>6</b>	<b>License</b>	<b>47</b>
<b>7</b>	<b>People</b>	<b>49</b>


<b>8</b>	<b>API</b>	<b>51</b>
8.1	qsrlib package . . . . .	51
8.2	qsrlib_io package . . . . .	51
8.3	qsrlib_qsrs package . . . . .	56
8.4	qsrlib_qstag package . . . . .	66
8.5	qsrlib_ros package . . . . .	69
8.6	qsrlib_utils package . . . . .	69
<b>9</b>	<b>Indices and tables</b>	<b>71</b>
	<b>Python Module Index</b>	<b>73</b>

QSRLib is a library that allows computation of Qualitative Spatial Relations and Calculi, as well as a development framework for rapid implementation of new QSRs.

The aims of QSRLib are to:

- provide a number of QSRs that are well known, and in common use in scientific community;
- expose these QSRs via a standard IO interface that allows quick and easy re-usability, including a ROS interface to allow use in cognitive robotic systems;
- provide a flexible and easy to use infrastructure that allows rapid development of new QSRs that extend the library;
- deliver abstracted QSRs over time in an aggregated representation that facilitates further inference.

A typical usage of QSRLib would be an intelligent system, such as a robot for example, which acquires visual data via an RGB-D camera, such as a Kinect, and via object recognition and skeleton tracking is able to perceive the individual entities in the world. The system can then make calls to QSRLib in order to abstract this input data and form a qualitative representation of the perceived world scene. This could then be used to recognise activities in natural scenes such as the one shown in the image below, using already learnt models expressed using QSRs in the QSRLib library.



QSRLib has been used in various research and teaching projects. Some selective case studies are briefly described. In<sup>1</sup> QSRLib was used to rapidly experiment with multiple different types of qualitative representations in order to identify the most suitable one for learning human motion behaviours as perceived by a mobile robot that was deployed for a duration of 6 weeks in an office environment. QSRLib was used to quickly experiment with suitable representations for classifying scenes and environments from visual data<sup>2,3</sup>. The library was also used to compute qualitative relations between a robot and humans moving in order to plan and execute safe path navigation taking into consideration their movement patterns<sup>4</sup>. The library has also been used in a number of teaching projects (e.g. recognizing gestures for controlling a device, recognizing someone having breakfast, etc.), allowing the students to concentrate on the more interesting, high level, parts of their projects rather than spending a good portion of their project time in developing the low level tools they need (and which are the same from project to project).

<sup>1</sup> Duckworth, P.; Gatsoulis, Y.; Jovan, F.; Hawes, N.; Hogg, D. C.; and Cohn, A. G. 2016. Unsupervised Learning of Qualitative Motion Behaviours by a Mobile Robot. In Proc. of the Intl. Conf. on Autonomous Agents and Multiagent Systems (AAMAS'16).

<sup>2</sup> Thippur, A.; Burbridge, C.; Kunze, L.; Alberti, M.; Folkesson, J.; Jensfelt, P.; and Hawes, N. 2015. A Comparison of Qualitative and Metric Spatial Relation Models for Scene Understanding. In 29th Conference on Artificial Intelligence (AAAI'15).

<sup>3</sup> Kunze, L.; Burbridge, C.; Alberti, M.; Thippur, A.; Folkesson, J.; Jensfelt, P.; and Hawes, N. 2014. Combining Top-down Spatial Reasoning and Bottom-up Object Class Recognition for Scene Understanding. In IEEE/RSJ International Conference on Intelligent Robots and Systems (IROS'14).

<sup>4</sup> Dondrup, C.; Bellotto, N.; Hanheide, M.; Eder, K.; and Leonards, U. 2015. A Computational Model of Human- Robot Spatial Interactions Based on a Qualitative Trajectory Calculus. Robotics 4(1):63–102.



# CHAPTER 1

---

## Get Started

---

A list of included QSRs can be found in this [link](#).

For installation instructions refer to the [install guidelines](#).

To get started with using QSRLib read and go through the [usage examples](#).

For QSR developers [this documentation page](#) provides all the details.

If you run into an issue please submit a ticket at [https://github.com/strands-project/strands\\_qsr\\_lib/issues](https://github.com/strands-project/strands_qsr_lib/issues).

For comments and feedback please use the ticket system as well at [https://github.com/strands-project/strands\\_qsr\\_lib/issues](https://github.com/strands-project/strands_qsr_lib/issues).

QSRLib is released under [MIT license](#).





## Qualitative Distance Calculus

### Description

*Qualitative Distance Calculus* (QDC) relations define qualitative spatial distance relations between two objects according to the relations names and distance thresholds defined by the user.

### Relations

The relations are defined by the user-specified relations names and the corresponding distance thresholds.

### API

The API can be found [here](#).

### References

## Probabilistic Qualitative Distance Calculus

### Description

*Probabilistic Qualitative Distance Calculus* (PQDC) relations define qualitative spatial distance relations between two objects according to the relations names and distance thresholds defined by the user, just like *Qualitative Distance Calculus*, with the difference that they are modelled as Gaussian distributions allowing overlap between the boundaries and fuzzy selection in the common areas.

## Relations

The relations are defined by the user-specified relations names and the corresponding distance thresholds.

## API

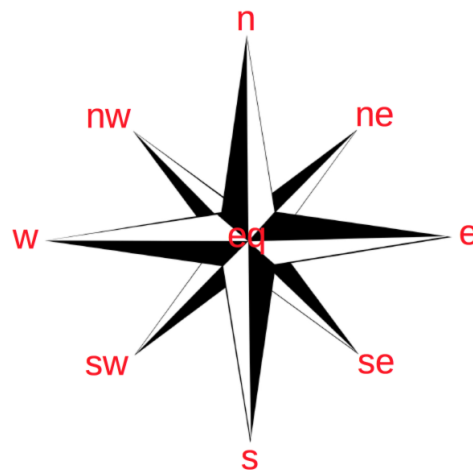
The API can be found [here](#).

## Cardinal Directions

### Description

*Cardinal Directions* (CarDir) are compass relations between two objects, and their minimum set consists of four relations north (n), east (e), south (s) and west (w). Intermediate relations between the main relations are north-east (ne), south-east (se), south-west (sw) and north-west (nw). These relations are shown schematically in the compass rose shown in the figure below, with the addition of an ‘equal’ (eq) relation when the objects are together.

For the computation of cardinal directions between two regions we use a point-based model (examples are<sup>1234</sup>), i.e. we approximate the regions by their centroid.



## API

The API can be found [api](#).

---

<sup>1</sup> Frank, A.U., 1990. Qualitative Spatial Reasoning about Cardinal Directions. In M. Mark & D. White, eds. Autocarto 10. Baltimore: ACSM/ASPRS.

<sup>2</sup> Frank, A.U., 1992. Qualitative spatial reasoning about distances and directions in geographic space. Journal of Visual Languages & Computing, 3(4), pp.343–371.

<sup>3</sup> Frank, A.U., 1996. Qualitative Spatial Reasoning: Cardinal Directions as an Example. Geographical Information Systems, 10(3), pp.269–290.

<sup>4</sup> Ligozat, G.E., 1998. Reasoning about Cardinal Directions. Journal of Visual Languages & Computing, 9(1), pp.23–44.

## References

# Moving or Stationary

## Description

*Moving or Stationary* (MOS) is a simple qualitative relation of an object determining whether it is moving or not with respect to its coordinate frame origin.

## Relations

The relations are simply:

- **moving** when the object is found to have changed its position between two given frames,
- **stationary** when the object is found to not have changed its position between two given frames.

## API

The API can be found [here](#).


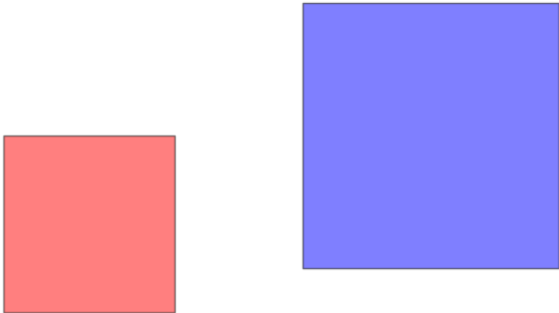

# Minimal Working Example

## Description

*Minimal Working Example* (MWE) is a simple directional QSR aimed to demonstrate how to implement a new QSR and integrate it in QSRlib.

## Relations

All the possible MWE relations between a blue object X and a red object Y are:

Relation	Illustration	Interpretation
X left Y		X is to the left of Y.
X right Y		X is to the right of Y.
		

## API

The API can be found [here](#).

## Qualitative Trajectory Calculus *b*

### Description

#### API

The API can be found [here](#).

### References

## Qualitative Trajectory Calculus *c*

### Description

#### API

The API can be found [here](#).

### References

## Qualitative Trajectory Calculus *bc*

### Description

#### API

The API can be found [here](#).

### References

## Rectangle Algebra

### Description

*Rectangle Algebra* (RA)<sup>12</sup> computes *Allen's Interval Algebra* relations on the projected to their xy-axes segments between two 2D-rectangles.

---

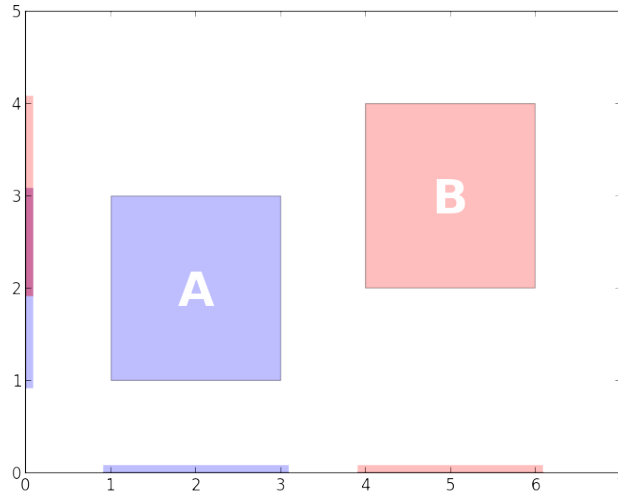
1

16. Balbiani, J.-F. Condotta and L. F. del Cerro: A model for reasoning about bi-dimensional temporal relations. In Proceedings of the Sixth International Conference on Principles of Knowledge Representation and Reasoning (KR'98), A.G. Cohn, L. K. Schubert and S. C. Shapiro (eds). Morgan Kaufmann, pp. 124–130. Trento, Italy, June 2–5 1998.

2

## Relations

For example the RA relation between boxes A and B in the case depicted in the figure below is  $A (<, \circ) B$ .



The full set of the RA relations is determined by *Allen's Interval Algebra* relations. Therefore, since there are 13 Allen's relations, RA defines 169 possible relations over the xy segments of two rectangles.

## API

The API can be found [here](#).

## References

### Region Connection Calculus 2

#### Description

*Region Connection Calculus* (RCC)<sup>12</sup> is intended to serve for qualitative spatial representation and reasoning. RCC abstractly describes regions (in Euclidean space, or in a topological space) by their possible relations to each other.

RCC2 is the simplest form of RCC and consists of 2 basic relations that are possible between two regions. It is a stripped down version of *RCC8*. The mapping from RCC8 to RCC2 can be seen below:

16. Balbiani, J.-F. Condotta and L. F. del Cerro: A new tractable subclass of the rectangle algebra. In Proceedings of the Sixteenth International Joint Conference on Artificial Intelligence (IJCAI'99), T. Dean (ed.). Morgan Kaufmann, pp. 442–447. Stockholm, Sweden, July 31–August 6, 1999.


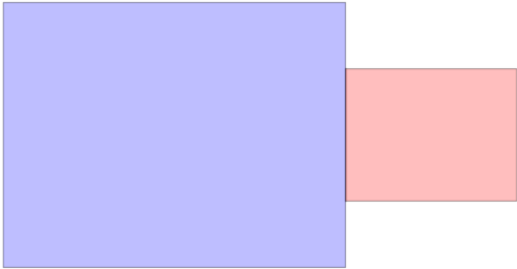
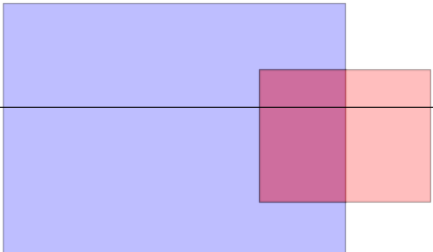
<sup>1</sup> Randell, D. A., Cui, Z. and Cohn, A. G.: A spatial logic based on regions and connection, Proc. 3rd Int. Conf. on Knowledge Representation and Reasoning, Morgan Kaufmann, San Mateo, pp. 165–176, 1992. ([link](#))

<sup>2</sup> Anthony G. Cohn, Brandon Bennett, John Gooday, Micholas Mark Gotts: Qualitative Spatial Representation and Reasoning with the Region Connection Calculus. *GeoInformatica*, 1, 275–316, 1997.

RCC8	RCC2
dc	dc
ec	c
po	
tpp	
ntpp	
eq	
tppi	
ntppi	

## Relations

All the possible RCC5 relations between a blue object X and a red object Y are:

Relation	Illustration	Interpretation
$X \text{ dc } Y$		X is disconnected from Y.
$X \text{ c } Y$		X is connected to Y.
12		Chapter 2. QSRs



## API

The API can be found [here](#).

## References

# Region Connection Calculus 4

## Description

*Region Connection Calculus* (RCC)<sup>12</sup> is intended to serve for qualitative spatial representation and reasoning. RCC abstractly describes regions (in Euclidean space, or in a topological space) by their possible relations to each other.

RCC4 consists of 4 basic relations that are possible between two regions; it is a stripped down version of *RCC8*. The mapping from RCC8 to RCC4 can be seen below:


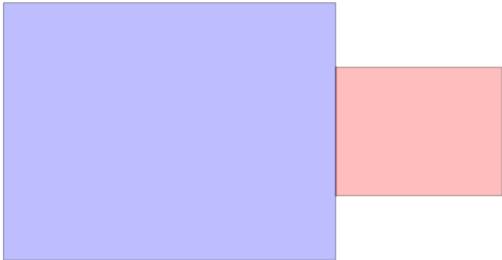
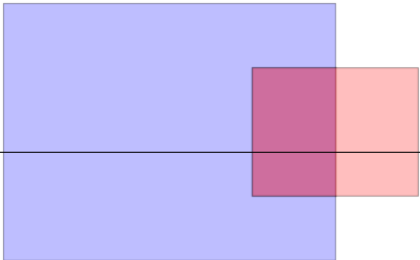
RCC8	RCC4
dc	dc
ec	po
po	
tpp	pp
ntpp	
eq	
tppi	ppi
ntppi	

## Relations

All the possible RCC4 relations between a blue object X and a red object Y are:

<sup>1</sup> Randell, D. A., Cui, Z. and Cohn, A. G.: A spatial logic based on regions and connection, Proc. 3rd Int. Conf. on Knowledge Representation and Reasoning, Morgan Kaufmann, San Mateo, pp. 165–176, 1992. ([link](#))

<sup>2</sup> Anthony G. Cohn, Brandon Bennett, John Gooday, Micholas Mark Gotts: Qualitative Spatial Representation and Reasoning with the Region Connection Calculus. *GeoInformatica*, 1, 275–316, 1997.

Relation	Illustration	Interpretation
$X \text{ dc } Y$		X is disconnected from Y.
$X \text{ po } Y$		X is partially overlapping Y.
14		Chapter 2. QSRs

## API

The API can be found [here](#).

## References

# Region Connection Calculus 5

## Description

*Region Connection Calculus* (RCC)<sup>12</sup> is intended to serve for qualitative spatial representation and reasoning. RCC abstractly describes regions (in Euclidean space, or in a topological space) by their possible relations to each other.

RCC5 consists of 5 basic relations that are possible between two regions; it is a stripped down version of *RCC8*. The mapping from RCC8 to RCC5 can be seen below:

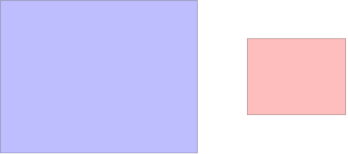
RCC8	RCC5
dc	dr
ec	
po	po
tpp	pp
ntpp	
eq	eq
tppi	ppi
ntppi	

## Relations

All the possible RCC5 relations between a blue object X and a red object Y are:

<sup>1</sup> Randell, D. A., Cui, Z. and Cohn, A. G.: A spatial logic based on regions and connection, Proc. 3rd Int. Conf. on Knowledge Representation and Reasoning, Morgan Kaufmann, San Mateo, pp. 165–176, 1992. ([link](#))

<sup>2</sup> Anthony G. Cohn, Brandon Bennett, John Gooday, Micholas Mark Gotts: Qualitative Spatial Representation and Reasoning with the Region Connection Calculus. *GeoInformatica*, 1, 275–316, 1997.

Relation	Illustration	Interpretation
$X \text{ dr } Y$		X is discrete from Y.
$X \text{ po } Y$		X is partially overlapping Y.
$X \text{ pp } Y$		X is a proper part of Y.

## API

The API can be found [here](#).

## References

# Region Connection Calculus 8

## Description

*Region Connection Calculus* (RCC)<sup>12</sup> is intended to serve for qualitative spatial representation and reasoning. RCC abstractly describes regions (in Euclidean space, or in a topological space) by their possible relations to each other.

RCC8 consists of 8 basic relations that are possible between two regions.


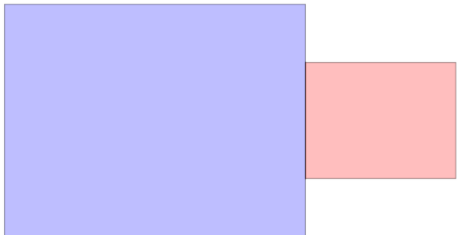
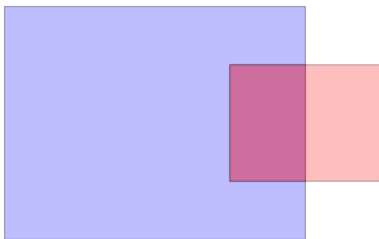
## Relations

All the possible RCC8 relations between a blue object X and a red object Y are:

---

<sup>1</sup> Randell, D. A., Cui, Z. and Cohn, A. G.: A spatial logic based on regions and connection, Proc. 3rd Int. Conf. on Knowledge Representation and Reasoning, Morgan Kaufmann, San Mateo, pp. 165–176, 1992. ([link](#))

<sup>2</sup> Anthony G. Cohn, Brandon Bennett, John Gooday, Micholas Mark Gotts: Qualitative Spatial Representation and Reasoning with the Region Connection Calculus. *GeoInformatica*, 1, 275–316, 1997.

Relation	Illustration	Interpretation
$X \text{ dc } Y$		X is disconnected from Y.
$X \text{ ec } Y$		X is externally connected to Y.
		
18		Chapter 2. QSRs
$X \text{ po } Y$		X is partially overlapping Y.

## API

The API can be found [here](#).

## References

# Ternary Point Configuration Calculus

## Description

*Ternary Point Configuration Calculus* (TPCC) deals with point-like objects in the 2D-plane. It is a application based variant of the Double Cross calculus, allowing finer distinctions of positional information than the calculi presented before.

## Relations

### See also:

[Introduction to the Ternary Point Configuration Calculus](#)

## API

The API can be found [here](#).

## References

Currently, the following QSRs are included in the library:

ID	Name	Links	Reference
<b>argd</b>	Qualitative Distance Calculus	<a href="#">descr.</a> <a href="#">l</a> <a href="#">api</a>	<sup>7</sup>
<b>argprobd</b>	Probabilistic Qualitative Distance Calculus	<a href="#">descr.</a> <a href="#">l</a> <a href="#">api</a>	
<b>cardir</b>	Cardinal Directions	<a href="#">descr.</a> <a href="#">l</a> <a href="#">api</a>	<sup>1</sup>
<b>mos</b>	Moving or Stationary	<a href="#">descr.</a> <a href="#">l</a> <a href="#">api</a>	
<b>mwe</b>	Minimal Working Example	<a href="#">descr.</a> <a href="#">l</a> <a href="#">api</a>	
<b>qtcbbs</b>	Qualitative Trajectory Calculus <i>b</i>	<a href="#">descr.</a> <a href="#">l</a> <a href="#">api</a>	<sup>89</sup>
<b>qtccs</b>	Qualitative Trajectory Calculus <i>c</i>	<a href="#">descr.</a> <a href="#">l</a> <a href="#">api</a>	<sup>89</sup>
<b>qtcbcs</b>	Qualitative Trajectory Calculus <i>bc</i>	<a href="#">descr.</a> <a href="#">l</a> <a href="#">api</a>	<sup>89</sup>
<b>ra</b>	Rectangle Algebra	<a href="#">descr.</a> <a href="#">l</a> <a href="#">api</a>	<sup>5</sup>
<b>rcc2</b>	Region Connection Calculus 2	<a href="#">descr.</a> <a href="#">l</a> <a href="#">api</a>	<sup>23</sup>
<b>rcc4</b>	Region Connection Calculus 4	<a href="#">descr.</a> <a href="#">l</a> <a href="#">api</a>	<sup>23</sup>
<b>rcc5</b>	Region Connection Calculus 5	<a href="#">descr.</a> <a href="#">l</a> <a href="#">api</a>	<sup>23</sup>
<b>rcc8</b>	Region Connection Calculus 8	<a href="#">descr.</a> <a href="#">l</a> <a href="#">api</a>	<sup>23</sup>
<b>tpcc</b>	Ternary Point Configuration Calculus	<a href="#">descr.</a> <a href="#">l</a> <a href="#">api</a>	<sup>4</sup>

## Special Topics

### Allen's Interval Algebra

#### Description

*Allen's Interval Algebra*<sup>1</sup> (AIA) is a system for reasoning about temporal relations. The calculus defines possible relations between time intervals and provides a composition table that can be used as a basis for reasoning about temporal descriptions of events<sup>2</sup>.

AIA is used in a variety of QSRs and other topics in QSRLib, e.g. in the *Regional Algebra* QSR, in the *QSR graphs*, etc.

<sup>7</sup> Clementini, E.; Felice, P. D.; and Hernandez, D. 1997. Qualitative representation of positional information. *Artificial Intelligence* 95(2):317–356.

<sup>1</sup> Frank, A. U. 1990. Qualitative Spatial Reasoning about Cardinal Directions. In Mark, M., and White, D., eds., *Au- tocarto 10*. Baltimore: ACSM/ASPRS.

<sup>8</sup> Van de Weghe, N.; Cohn, A.; De Tre , B.; and De Maeyer, P. 2005. A Qualitative Trajectory Calculus as a basis for representing moving objects in Geographical Information Systems. *Control and Cybernetics* 35(1):97–120.

<sup>9</sup> Delafontaine, M.; Cohn, A. G.; and Van de Weghe, N. 2011. Implementing a qualitative calculus to analyse moving point objects. *Expert Systems with Applications* 38(5):5187–5196.

5

16. Balbiani, J.-F. Condotta and L. F. del Cerro: A model for reasoning about bi-dimensional temporal relations. In *Proc. of the Sixth International Conference on Principles of Knowledge Representation and Reasoning (KR'98)*, A.G. Cohn, L. K. Schubert and S. C. Shapiro (eds). Morgan Kaufmann, pp. 124–130. Trento, Italy, June 2–5 1998.

2

4. (a) Randell, Z. Cui and A. G. Cohn: A spatial logic based on regions and connection. In *Proc. 3rd Int. Conf. on Knowledge Representation and Reasoning*, Morgan Kaufmann, San Mateo, pp. 165–176, 1992.

3

1. (a) Cohn, B. Bennett, J. Gooday and M. M. Gotts: Qualitative Spatial Representation and Reasoning with the Region Connection Calculus. *GeoInformatica*, 1, pp. 275–316, 1997.

<sup>4</sup> Moratz, R.; Nebel, B.; and Freksa, C. 2003. Qualita- tive spatial reasoning about relative position: The tradeoff between strong formal properties and successful reasoning about route graphs. In Freksa, C.; Brauer, W.; Habel, C.; and Wender, K. F., eds., *Lecture Notes in Artificial Intelligence* 2685: Spatial Cognition III. Berlin, Heidelberg: Springer Verlag. 385–400.


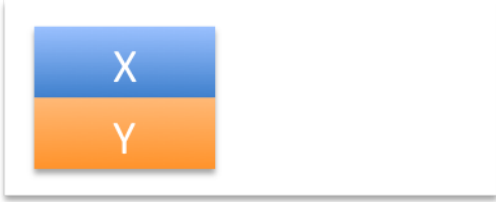





<sup>1</sup> James F. Allen: Maintaining knowledge about temporal intervals. *Communications of the ACM*, 1983.

<sup>2</sup> Wikipedia: Allen's interval algebra. Wikipedia, accessed October 2015, [https://en.wikipedia.org/wiki/Allen%27s\\_interval\\_algebra](https://en.wikipedia.org/wiki/Allen%27s_interval_algebra)



## Relations

Allen's Interval Algebra defines 13 possible qualitative temporal base relations between two intervals X and Y:

Relation	Inverse	Illustration	Interpretation
$X < Y$	$Y > X$		X takes place before Y.
$X = Y$	$Y = X$		X is equal to Y.
$X \text{ m } Y$	$Y \text{ mi } X$		X meets Y.
$X \text{ o } Y$	$Y \text{ oi } X$		X overlaps with Y.
$X \text{ d } Y$	$Y \text{ di } X$		X takes place during Y.
$X \text{ s } Y$	$Y \text{ si } X$		X starts Y.
$X \text{ f } Y$	$Y \text{ fi } X$		X finishes Y.

## References

## Qualitative Spatio-Temporal Activity Graphs

### Description

A Qualitative Spatio-Temporal Activity Graph (QSTAG) provides a compact and efficient graph structure to represent both qualitative spatial and temporal information about entities, allowing the use of standard graph comparison techniques.

We request the QSTAG in the QSRLib framework using the dynamic argument dictionary: `dynamic_args["qstag"]` in the QSRLib Request Message, and it is returned in the QSRLib Response Message as a class `qstag()`, with main class components `episodes (list)`, `graph (iGraph object)` and `graphlets() (class)`.

### Episodes

To begin, the `QSR_World_Trace` is converted into a QSR Episode representation. We define a QSR episode as a compressed, subsequent, set of the same qualitative relation between a set of entities. An episode is then expressed as a tuple containing an entity set, a set of QSR relations, and an interval of time over which they hold. An example episode:

`( [human, door], {QTCbs: [+ , 0]}, (0, 10) )`.

The list of all QSR episodes generated from the `QSR_World_Trace` is returned in:

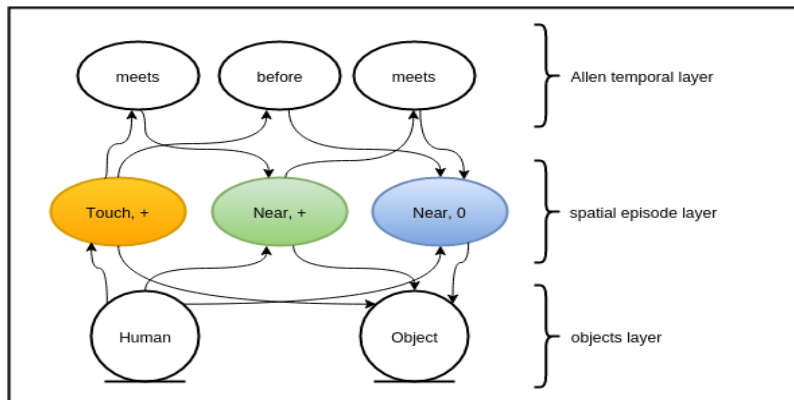
`QSRLib_Response_Message.qstag.episodes`

### QSTAG

From a list of QSR episodes, a QSTAG is generated by abstracting over the temporal sequence of episodes. This is done by taking the Allen interval algebra (IA)<sup>1</sup> relation between each pair of episodes in the set. The structure of a QSTAG is comprised of the following three layers, and a directed edge set:

- An objects layer, containing one nodes per unique object in the set of QSR episodes.
- A spatial episode layer, containing one node per QSR episode in the given set.
- An Allen temporal relations layer, containing one node per pair of QSR episodes and encoding the IA relation that holds between the two QSR episodes.

An example of a QSTAG:



<sup>1</sup> James F. Allen: Maintaining knowledge about temporal intervals. Communications of the ACM, 1983.

consisting of two objects, three QSR episodes (encoding Argument Distance and QTCbs relations), and three IA relation nodes which hold between the episodes' intervals.

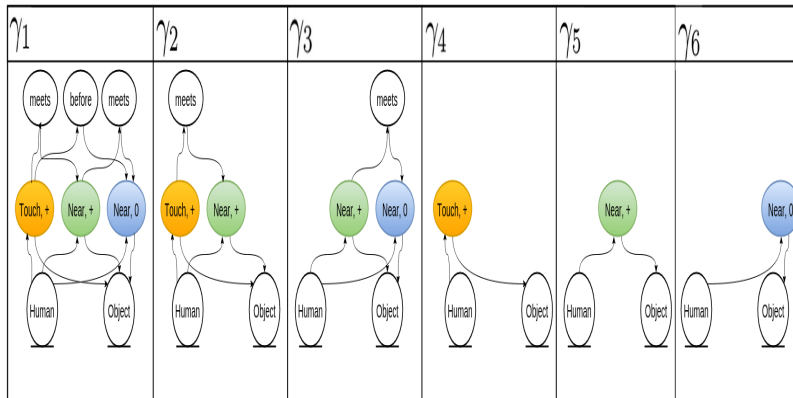
For a QSTAG, an iGraph object is returned in `QSRLib_Response_Message.qstag.graph` and a utility function is provided for creating a dot image file, available in `qsrlib_qstag.utils.graph2dot(<< qstag >>, "<<file_path>>.dot")` module.

## Graphlets

A graphical representation of a timeseries of QSRs facilitates the use of graph matching techniques. Given a QSTAG, it is possible to represent this as a set of overlapping subgraphs with certain properties. We define these sub-graphs as graphlets with properties:

- they maintain the layer structure of a QSTAG,
- the objects layer is restricted to at most  $n$  objects,
- the spatial episode layer contains up to  $m$  QSR episode nodes which are contiguous in time; this allows the sub-graphs to temporally overlap,
- the temporal layer contains up to  $(m*(m-1))/2$  IA relation nodes (one per pair of spatial episode nodes), where  $n$  and  $m$  are supplied parameters in the dynamic argument dictionary (more details below).

This allows the QSTAG to be represented as a bag of overlapping graphlets, where each graphlet obeys the four properties. The example QSTAG above can be represented as a set of six graphlets which hold the above properties using  $n=2$  and  $m=3$ . All are displayed here:



`Graphlets()` is a sub-class of a QSTAG and contains all the information about the graphlets of a QSTAG and is returned in:

`QSRLib_Response_Message.qstag.graphlets`

The main members of the Graphlet class are `graphlets` (a dictionary), `code_book` (a list) and `histogram` (a list).

Each graphlet generated from a QSTAG is represented as both an iGraph object, and also as a graph hash code for efficient comparisons. The `Graphlets.graphlets` dictionary combines the two as key-value pairs, where keys are unique hash codes, and values are the corresponding iGraph objects; Returned in:

`QSRLib_Response_Message.qstag.graphlets.graphlets.`

Also returned in the Response Message is a code book of the unique hash codes, and a histogram of the number of occurrences in the QSTAG (both lists - in the same order); Returned in:

`QSRLib_Response_Message.qstag.graphlets.code_book` `QSRLib_Response_Message.qstag.graphlets.histogram`

A code book and histogram lists are intended to be zipped together and allow for easy post analysis of multiple QSTAGs representing multiple observations. Implementation details of these attributes are given in the below section.

## Usage

To use, first create a `QSR_World_Trace` (`qsrlib_response_message`) in the normal way.

### Standard Steps for Creating QSR\_World\_Trace:

- Create a QSRLib object
- Convert your data in to QSRLib standard input format
- Make a request to QSRLib (or a request to QSRLib using ROS)

### Steps for Creating a QSTAG:

Make sure “qstag” is a key of the dynamic argument dictionary when you make a request to QSRLib. Then the response message will contain a QSTAG object:

```
qstag = qsrlib_response_message.qstag
```

The value of the `dynamic_args["qstag"]` dictionary must contain a dictionary of graphlet *parameters*, which includes the min and max number of object rows included in the graphlet and a maximum number of spatial episode nodes. Optionally a dictionary of *object types* can also be supplied. Also, if you want the spatial relations only created for certain objects, use the *qsr\_for* dictionary. An example is give here:

```
object_types = {"o1": "Human",
               "o2": "Chair"}

which_qsr = ["qtcbs", "argd", "mos"]

dynamic_args = {"qtcbs": {"quantisation_factor": args.quantisation_factor,
                        "validate": args.validate,
                        "no_collapse": args.no_collapse,
                        "qsrs_for": [("o1", "o2"), ("o1", "o3")]},

               "argd": {"qsr_relations_and_values": args.distance_threshold,
                       "qsrs_for": [("o1", "o2")]},

               "mos": {"qsrs_for": [("o1"), ("o2")]},

               "qstag": {"params" : {"min_rows":1, "max_rows":1, "max_eps":3}
                       {"object_types" : object_types}}
}
```

## Visualize the QSTAG

A utility function to save the QSTAG as a dot file, and convert it to a png image is provided in the *qsrlib\_qstag.utils.graph2dot*(`<qstag>`, “<file\_path>.dot”) module. E.g.

```
qstag = qsrlib_response_message.qstag
qsrlib_qstag.utils.graph2dot(qstag, '/tmp/act_gr.dot')
os.system('dot -Tpng /tmp/act_gr.dot -o /tmp/act_gr.png')
```

## Parse the Episodes, QSTAG and Graphlets

```
qstag = qsrlib_response_message.qstag

print("All the Episodes...")
```

```
for episode in qstag.episodes:
    print(episode)

print("The QSTAG iGraph: \n", qstag.graph)

print("All the Graph NODES:")
for node in qstag.graph.vs():
    print(node)

print("All the Graph EDGES:")
for edge in qstag.graph.es():
    print(edge, " from: ", edge.source, " to: ", edge.target)

print("Graphlets:")
for i, j in qstag.graphlets.graphlets.items():
    print("\n", i, j)

print("Histogram:")
for i, j in zip(qstag.graphlets.code_book, qstag.graphlets.histogram):
    print("\n", i, ": ", j)
```

### Example of QSTAG code

An example script for generating a simple QSTAG is available in `/strands_qsr_lib/qsr_lib/scripts/`:

```
./qstag_example.py <qsr_name>
```

e.g.

```
./qstag_example.py qtcbs
```

## References

### Allen's Interval Algebra

*Allen's Interval Algebra* is a calculus for temporal reasoning. For further details see [this page](#).

### Qualitative Spatio-Temporal Activity Graphs

QSRlib provides also functionalities to represent time-series QSRs as a graph structure, called *Qualitative Spatio-Temporal Activity Graphs* (QSTAG). For details, please refer to its [documentation](#).

## References

### Dependencies

- *numpy* which usually gets installed with python.
- *matplotlib* is used by some visualization modules, but again it should be already installed in your system.
- *igraph* (used by *QSTAGs*).
  - In linux it should be in your distro's repositories. For example in modern ubuntu you can install it as `apt-get install python-igraph` (don't forget the *sudo* if needed).
  - For other systems please refer to [igraph](#) installation instructions.

### Install as

You can install QSRLib as a standalone python package, or if you have ROS installed and you want to use it within ROS you can install as a ROS package. The installation steps for each are explained below.

#### standalone python package

Installation as a python package consists of the following two steps:

1. Clone the [QSRLib git repository](#).
2. Include the QSRLib source folder.

For example, let's say you want to install it in your home directory. Then the bash commands for the above two steps are:

```
git clone https://github.com/strands-project/strands_qsr_lib.git
export PYTHONPATH=$HOME/strands_qsr_lib/qsr_lib/src:$PYTHONPATH
```

---

**Note:** You can also include the export in your `.bashrc` file.

---

## ROS catkin package

You need to firstly follow the [installation instructions for ROS](#). Then clone the [QSRLib git repository](#) in your catkin workspace `src` folder, and don't forget to make it.

---

**Note:** For [STRANDS](#) developers and users, note that QSRLib can be installed using the usual [software guidelines](#).

---

## Verify installation

Depending on whether it has been installed as a standalone python package as a ROS package, you can test that the installation and setup works as follows respectively:

### standalone python package

If QSRLib was installed as standalone python package, then firstly from the root directory where you installed QSRLib go to `qsr_lib/scripts/` directory and run the `mwe.py` script as follows:

```
./mwe rcc8
```

If you see an output similar to the following then everything is working fine.

```
rcc8 request was made at 2016-05-17 10:14:39.482158 and received at 2016-05-17_
↪10:14:39.482166 and finished at 2016-05-17 10:14:39.482805
---
Response is:
0.0: o2,o1: {'rcc8': 'dc'}; o2,o3: {'rcc8': 'po'}; o1,o3: {'rcc8': 'po'}; o1,o2: {'rcc8':
↪'dc'}; o3,o2: {'rcc8': 'po'}; o3,o1: {'rcc8': 'po'};
1.0: o2,o1: {'rcc8': 'dc'}; o2,o3: {'rcc8': 'po'}; o1,o3: {'rcc8': 'po'}; o1,o2: {'rcc8':
↪'dc'}; o3,o2: {'rcc8': 'po'}; o3,o1: {'rcc8': 'po'};
2.0: o2,o1: {'rcc8': 'po'}; o2,o3: {'rcc8': 'po'}; o1,o3: {'rcc8': 'po'}; o1,o2: {'rcc8':
↪'po'}; o3,o2: {'rcc8': 'po'}; o3,o1: {'rcc8': 'po'};
3.0: o2,o1: {'rcc8': 'ec'}; o2,o3: {'rcc8': 'po'}; o1,o3: {'rcc8': 'po'}; o1,o2: {'rcc8':
↪'ec'}; o3,o2: {'rcc8': 'po'}; o3,o1: {'rcc8': 'po'};
4.0: o2,o1: {'rcc8': 'ec'}; o2,o3: {'rcc8': 'po'}; o1,o3: {'rcc8': 'dc'}; o1,o2: {'rcc8':
↪'ec'}; o3,o2: {'rcc8': 'po'}; o3,o1: {'rcc8': 'dc'};
```

## ROS catkin package

If QSRLib was installed as a ROS package and given that your ROS installation is setup and works, then firstly bring a `roscore` up if you don't have one already:

```
roscore
```

Then bring the QSRLib server node up:



```
roslaunch qsr_lib qsr_lib_ros_server.py
```

You should see a message:

```
[INFO] [WallTime: 1463477006.669860] QSRlib_ROS_Server up and running, listening to: ↵
↵qsr_lib/request
```

Then you can request QSRs by running for example:

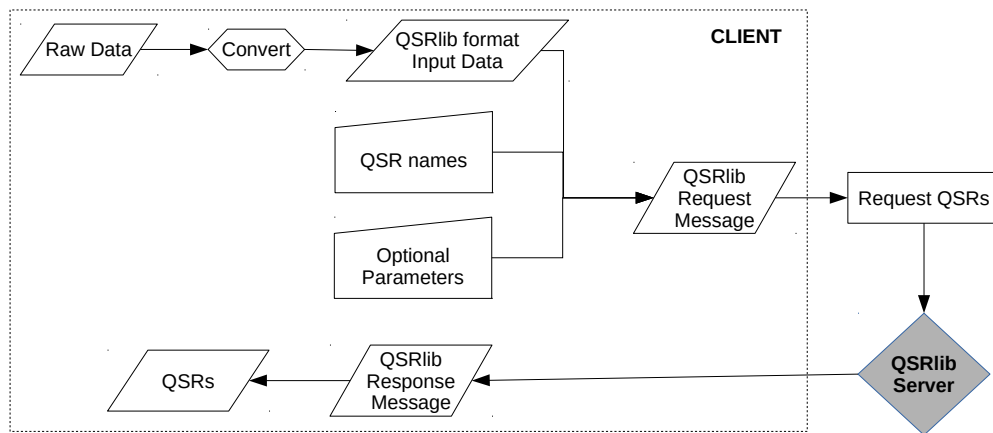
```
roslaunch qsr_lib example_extended.py rcc8 --ros
```

And you should see an output similar to the one below:

```
rcc8 request was made at 2016-05-17 10:24:49.355499 and received at 2016-05-17 ↵
↵10:24:50.014800 and finished at 2016-05-17 10:24:50.015549
---
Response is:
0.0: o2,o1:{'rcc8': 'dc'}; o1,o2:{'rcc8': 'dc'}; o1,o3:{'rcc8': 'dc'}; o1,o4:{'rcc8':
↵'dc'}; o2,o4:{'rcc8': 'dc'}; o2,o3:{'rcc8': 'dc'}; o3,o2:{'rcc8': 'dc'}; o3,o1:{
↵'rcc8': 'dc'}; o3,o4:{'rcc8': 'ntpp'}; o4,o3:{'rcc8': 'ntppi'}; o4,o2:{'rcc8': 'dc'}
↵; o4,o1:{'rcc8': 'dc'};
1.0: o2,o1:{'rcc8': 'dc'}; o1,o2:{'rcc8': 'dc'}; o1,o3:{'rcc8': 'dc'}; o1,o4:{'rcc8':
↵'dc'}; o2,o4:{'rcc8': 'dc'}; o2,o3:{'rcc8': 'dc'}; o3,o2:{'rcc8': 'dc'}; o3,o1:{
↵'rcc8': 'dc'}; o3,o4:{'rcc8': 'ntpp'}; o4,o3:{'rcc8': 'ntppi'}; o4,o2:{'rcc8': 'dc'}
↵; o4,o1:{'rcc8': 'dc'};
2.0: o2,o1:{'rcc8': 'dc'}; o1,o2:{'rcc8': 'dc'}; o1,o3:{'rcc8': 'ec'}; o1,o4:{'rcc8':
↵'po'}; o2,o4:{'rcc8': 'dc'}; o2,o3:{'rcc8': 'dc'}; o3,o2:{'rcc8': 'dc'}; o3,o1:{
↵'rcc8': 'ec'}; o3,o4:{'rcc8': 'ntpp'}; o4,o3:{'rcc8': 'ntppi'}; o4,o2:{'rcc8': 'dc'}
↵; o4,o1:{'rcc8': 'po'};
```



The following figure presents a flowchart with the main step processes for computing QSRs via the library. Raw data first needs to be converted into the common input data format of QSRLib, which represents a timeseries of the states of the perceived objects, such as Cartesian position and rotation, size of the object in each dimension, and allows other custom information about the objects to be kept on a per QSR-need basis. Utility functions are provided that allow easy conversion of the raw data to this standard input data structure. This input data structure, the names of the requested QSRs to be computed and other options that control their behaviours are used to create a request message to the QSRLib server, which upon computation returns a response message that includes the computed QSRs as an output data structure similar to the input one, i.e. a timeseries of the QSRs between the objects, as well as other information.



The following minimal working example explains how to conduct these steps and use the library to compute QSRs from your data.

## Minimal Working Example

Compute QSRs with the MWE script *mwe.py* in *strands\_qsr\_lib/qsr\_lib/scripts/*:

```
./mwe.py <qsr_name>
```

e.g.

```
./mwe.py rcc8
```

MWE source code:

```
#!/usr/bin/env python
# -*- coding: utf-8 -*-
from __future__ import print_function, division
from qsrlib.qsrlib import QSRlib, QSRlib_Request_Message
from qsrlib_io.world_trace import Object_State, World_Trace
import argparse

def pretty_print_world_qsr_trace(which_qsr, qsrlib_response_message):
    print(which_qsr, "request was made at ", str(qsrlib_response_message.timestamp_
↪request_made)
        + " and received at " + str(qsrlib_response_message.timestamp_request_
↪received)
        + " and computed at " + str(qsrlib_response_message.timestamp_qsr_
↪computed))
    print("---")
    print("Response is:")
    for t in qsrlib_response_message.qsrs.get_sorted_timestamps():
        foo = str(t) + ": "
        for k, v in zip(qsrlib_response_message.qsrs.trace[t].qsrs.keys(),
            qsrlib_response_message.qsrs.trace[t].qsrs.values()):
            foo += str(k) + ":" + str(v.qsr) + "; "
        print(foo)

if __name__ == "__main__":
    #_
    ↪*****
    # create a QSRlib object if there isn't one already
    qsrlib = QSRlib()

    #_
    ↪*****
    # parse command line arguments
    options = sorted(qsrlib.qsrs_registry.keys())
    parser = argparse.ArgumentParser()
    parser.add_argument("qsr", help="choose qsr: %s" % options, type=str)
    args = parser.parse_args()
    if args.qsr in options:
        which_qsr = args.qsr
    else:
        raise ValueError("qsr not found, keywords: %s" % options)

    #_
    ↪*****
    # make some input data
    world = World_Trace()
    o1 = [Object_State(name="o1", timestamp=0, x=1., y=1., width=5., length=8.),
        Object_State(name="o1", timestamp=1, x=1., y=2., width=5., length=8.),
        Object_State(name="o1", timestamp=2, x=1., y=3., width=5., length=8.)]

    o2 = [Object_State(name="o2", timestamp=0, x=11., y=1., width=5., length=8.),
```

```

        Object_State(name="o2", timestamp=1, x=11., y=2., width=5., length=8.),
        Object_State(name="o2", timestamp=2, x=11., y=3., width=5., length=8.)]
world.add_object_state_series(o1)
world.add_object_state_series(o2)

#_
↪ *****
# make a QSRLib request message
qsrlib_request_message = QSRLib_Request_Message(which_qsr=which_qsr, input_
↪ data=world)
# request your QSRs
qsrlib_response_message = qsrlib.request_qsrs(request_message=qsrlib_request_
↪ message)

#_
↪ *****
# print out your QSRs
pretty_print_world_qsr_trace(which_qsr, qsrlib_response_message)

```

## Line-by-line explanation

Basically the above code consists of the following simple steps:

- Create a *QSRLib* object
- Convert your data in to QSRLib standard input format
- Make a request to QSRLib
- Parse the QSRLib response

With the first three being the necessary ones and the parsing step provided as an example to give you insight on the QSRLib response data structure.

### Create a *QSRLib* object

```
qsrlib = QSRLib()
```

**Note:** This step can be omitted if you want to use QSRLib with ROS.

### Convert your data in to QSRLib standard input format

Below is one way of creating your input data. You can find more details on how to convert your data in QSRLib input format in the Section about the *I/O data structures*.

```

world = World_Trace()
o1 = [Object_State(name="o1", timestamp=0, x=1., y=1., width=5., length=8.),
      Object_State(name="o1", timestamp=1, x=1., y=2., width=5., length=8.),
      Object_State(name="o1", timestamp=2, x=1., y=3., width=5., length=8.)]

o2 = [Object_State(name="o2", timestamp=0, x=11., y=1., width=5., length=8.),
      Object_State(name="o2", timestamp=1, x=11., y=2., width=5., length=8.),
      Object_State(name="o2", timestamp=2, x=11., y=3., width=5., length=8.)]

```

```
world.add_object_state_series(o1)
world.add_object_state_series(o2)
```

## Make a request to QSRlib

```
# make a QSRlib request message
qsrlib_request_message = QSRlib_Request_Message(which_qsr=which_qsr, input_data=world)
# request your QSRs
qsrlib_response_message = qsrlib.request_qsrs(request_message=qsrlib_request_message)
```

## Via ROS

If you want to use ROS then you need to firstly run the QSRlib ROS server as follows:

```
roslaunch qsr_lib qsrlib_ros_server.py
```

and the request is slightly different:

```
try:
    import rospy
    from qsrlib_ros.qsrlib_ros_client import QSRlib_ROS_Client
except ImportError:
    raise ImportError("ROS not found")
try:
    import cPickle as pickle
except:
    import pickle
client_node = rospy.init_node("qsr_lib_ros_client_example")
cln = QSRlib_ROS_Client()
qsrlib_request_message = QSRlib_Request_Message(which_qsr=which_qsr, input_data=world)
req = cln.make_ros_request_message(qsrlib_request_message)
res = cln.request_qsrs(req)
qsrlib_response_message = pickle.loads(res.data)
```

## Parse the QSRlib response

```
def pretty_print_world_qsr_trace(which_qsr, qsrlib_response_message):
    print(which_qsr, "request was made at ", str(qsrlib_response_message.timestamp_
↪request_made)
        + " and received at " + str(qsrlib_response_message.timestamp_request_
↪received)
        + " and computed at " + str(qsrlib_response_message.timestamp_qsrs_
↪computed))
    print("---")
    print("Response is:")
    for t in qsrlib_response_message.qsrs.get_sorted_timestamps():
        foo = str(t) + ": "
        for k, v in zip(qsrlib_response_message.qsrs.trace[t].qsrs.keys(),
                        qsrlib_response_message.qsrs.trace[t].qsrs.values()):
            foo += str(k) + ":" + str(v.qsr) + "; "
    print(foo)
```

## Advanced Topics

### I/O data structures

#### Input: *World\_Trace*

QSRlib accepts input in its own standard format, which is a *World\_Trace* object.

*World\_Trace* provides a number of convenience methods to convert your data into this format. One additional handy method, further to the one presented earlier in the *MWE* section, is *add\_object\_track\_from\_list*, which allows to add an object's positions stored in a list of tuples.

The main member of *World\_Trace* is *trace*, which is a python dictionary with keys being timestamps and values being objects of the class *World\_State*. In a *World\_State* object the main member is *objects*, which is again a dictionary with keys being the unique name of the object and values objects of the class *Object\_State*. An *Object\_State* object holds the information about an object in the world at that particular timestamp.

So for example to get the x-coordinate of an object called *o1* at timestamp 4 from a *World\_Trace* object called *world* we would write:

```
world.trace[4].objects['o1'].x
```

---

**Note:** *World\_Trace* should not be confused with the *QSRlib request message*.

---

#### Output: *World\_QSR\_Trace*

The standard output data structure is an object of type *World\_QSR\_Trace*.

The main member of *World\_QSR\_Trace* is *trace*, which is a dictionary with keys being the timestamps of the QSRs and usually matching those of *World\_Trace* (depends on QSR type, request parameters, missing values, etc.), and values being objects of the class *World\_QSR\_State*. In a *World\_QSR\_State* object the main member is *qsrs*, which is a dictionary where the keys are unique combinations of the objects for which the QSR is, and values being objects of the class *QSR*. The *QSR* object holds, among other information, the QSR value.

For example, for reading the *RCC8* relation at timestamp 4 between objects 'o1, o2' of a *world\_qsr* object we would do:

```
world_qsr.trace[4].qsrs['o1,o2'].qsr['rcc8']
```

A number of convenience slicing functions exist in the *class*.

---

**Note:** *World\_QSR\_Trace* should not be confused with the *QSRlib response message*.

---

## Request/Response messages

### Request message

Once we have our input data in the standard QSRlib input format, i.e. as a *World\_Trace* object, the next step is to create a request message that is passed as argument in the QSRlib request call (as also explained in the *MWE example*).

The request message is an object of the class `QSRlib_Request_Message`. The compulsory arguments are *input\_data* which is your *World\_Trace* object that you created before and the *which\_qsr* which is your requested QSR. If you want only one QSR to be computed it is a string, otherwise if you want to compute multiple QSRs in one call pass their names as a list. The optional argument *req\_made\_at* can be safely ignored. The second optional argument *dynamic\_args* is in brief a dictionary with your call and QSR specific parameters.

## Response message

The response message of QSRlib is an object of the class `QSRlib_Response_Message`. The main field of it is the *qsrs* one that holds your computed QSRs as a *World\_QSR\_Trace* object. The remaining ones are simply timestamps of the process and can be safely ignored.

## dynamic\_args

### Requesting QSRs for specific objects only

Each QSR has a default behavior for which objects to compute QSRs for. Typically, this is for all valid combinations of the objects in the *World\_Trace*. One way to compute QSRs for specific objects is to use the slicing utilities and subsample the *World\_Trace*. Still, this might not have the desired effect as most QSRs will also create relations for mirror pairs as well, e.g. the RCC relations computed for two objects *o1* and *o2* will be for both *o1,o2* as well as *o2,o1*.

For these reasons QSRlib allows the user to specify valid objects that are passed in the request in the *dynamic\_args* field. It is easier to explain the usage with the examples shown below.

For all cases assume that we have a *World\_Trace* of three objects *o1*, *o2* and *o3*, and we want to compute two dyadic QSRs *CARDIR* and *RCC8*, and one monadic *MOS*.

By default the dyadic QSRs will be computed for *o1,o2*; *o1,o3*; *o2,o3*; *o3,o1*; and *o3,o2*; and *mos* relations will be computed for *o1,o2*; and *o3*.

**Example 1:** Suppose we want to compute QSR relations for *o1,o2* for the dyadic QSRs and for *o1* and *o2* for *MOS*. All we need to do is define a *dynamic\_args* as follows (and then pass it to our request).

```
dynamic_args = {'for_all_qsrs': {'qsrs_for': [('o1', 'o2'), 'o1', 'o2']}}
```

**Example 2:** Now, suppose that we want to compute *CARDIR* relations for *o1,o2* and *o2,o3*, *RCC8* relations for *o1,o3* and *MOS* relations for *o1* only. This is possible by defining the following *dynamic\_args*:

```
dynamic_args = {'cardir': {'qsrs_for': [('o1', 'o2'), ('o2', 'o3')]},
                'rcc8': {'qsrs_for': [('o1', 'o3')]},
                'mos': {'qsrs_for': ['o1']}}
```

---

**Note:** We can mix the global namespace *for\_all\_qsrs* with the QSR specific namespace, but note that parameters in the QSR namespace always take precedence over the global one.

---

## QSR specific parameters

Further to the *qsrs\_for* option of *dynamic args* which is common for all QSRs, some of the QSRs allow some form of customization during the request call via their namespace in *dynamic\_args*. What options are available depends on each QSR and is the options are given and described in their own API pages.

An example is shown below using *MOS*, which can take a parameter called *'quantisation\_factor'* that determines the minimum distance of an object between two frames in order to be considered that it has moved.



```
dynamic_args = {'mos': {'quantisation_factor': 1.0}}
```

Of course we can still mix QSR specific parameters with common ones. So we wanted to compute MOS relations with the above quantisation factor for only object o1 when there are more we could do:

```
dynamic_args = {'mos': {'quantisation_factor': 1.0,  
                        'qsrs_for': ['o1']}}
```

## Graph representation

QSRlib provides also functionalities to represent time-series QSRs as a graph structure, called *Qualitative Spatio-Temporal Activity Graphs* (QSTAG). For details, please refer to its [documentation](#).

## ROS calls

The example of a ROS call in the [MWE](#) provides a good summary of the usage. For further details have a look in the API of the [ROS QSRlib client](#).



This section provides information for developers that wish extend QSRLib with new QSRs. This process consists of two steps:

1. Implement a new QSR
2. Register the new QSR with QSRLib

## Howto: New QSRs

### Implementation

Find below a minimally working example:

```
from __future__ import print_function, division
from qsrlib_qsr.qsr_dyadic_abstractclass import QSR_Dyadic_1t_Abstractclass

class QSR_MWE(QSR_Dyadic_1t_Abstractclass):
    _unique_id = "mwe"
    _all_possible_relations = ("left", "together", "right")
    _dtype = "points"

    def __init__(self):
        super(QSR_MWE, self).__init__()

    def _compute_qsr(self, data1, data2, qsr_params, **kwargs):
        return {
            data1.x < data2.x: "left",
            data1.x > data2.x: "right"
        }.get(True, "together")
```

## Line-by-line explanation

```
class QSR_MWE(QSR_Dyadic_1t_Abstractclass):
```

Our class inherits from one of the special case abstract classes (more to this later). For now, we need to define the following abstract properties.

```
_unique_id = "mwe"
_all_possible_relations = ("left", "together", "right")
_dtype = "points"
```

- `_unique_id`: This is the name of the QSR. You can call it what you want but it must be unique among all QSRs and preferably as short as possible with.
- `_all_possible_relations`: A list (or tuple) of all the possible values that the QSR can take. It can be anything you like.
- `_dtype`: With what type of data your QSR works with. For example, they might be points, or they might be bounding boxes. For what you can use look in the [QSR abstractclass](#) `self._dtype_map`.

Then you need to write one function that computes the QSR.

```
def _compute_qsr(self, data1, data2, qsr_params, **kwargs):
    return {
        data1.x < data2.x: "left",
        data1.x > data2.x: "right"
    }.get(True, "together")
```

---

**Note:** There are different types of parent classes that you can inherit from. You can see them in the [qsr\\_monadic\\_abstractclass.py](#), [qsr\\_dyadic\\_abstractclass.py](#), and, [qsr\\_triadic\\_abstractclass.py](#) module files.

If one of the “special case” classes like in this example the class [QSR\\_Dyadic\\_1t\\_Abstractclass](#) does not suit you then you can inherit from one level higher, i.e. from [QSR\\_Dyadic\\_Abstractclass](#) ( or from [QSR\\_Monadic\\_Abstractclass](#)). In this case you will also have to provide your own [make\\_world\\_qsr\\_trace](#) (see the special cases for some example ideas).

Lastly, if none of the monadic and dyadic family classes allow you to implement your QSR (e.g. you want a triadic QSR) then feel free to extend it in a similar manner, or file an [issue](#) and we will consider implementing it the quickest possible.

---

## Registration

Add to `strands_qsr_lib/qsr_lib/src/qsr_lib_qsr/_init__.py` the following:

Import your class name in the imports (before the `qsrs_registry` line). E.g. for above QSR add the following line:

```
from qsr_new_mwe import QSR_MWE
```

Add the new QSR class name in `qsrs_registry`. E.g. for above QSR:

```
qsrs_registry = (<some other QSR class names>,
                QSR_MWE)
```

## Advanced Topics

### QSR specific parameters

It is possible to change the behavior of a QSR via passing dynamically during the request call argument parameters in one of its fields that is called *dynamic\_args*. It is recommended to read first the documentation on how it is used in [this page](#).

In order use QSR specific parameters you will have to overwrite the method `_process_qsr_parameters_from_request_parameters(self, req_params, **kwargs)` in your QSR implementation.

Below is an example on how to do it from *MOS* QSR.

```
def _process_qsr_parameters_from_request_parameters(self, req_params, **kwargs):
    """Extract QSR specific parameters from the QSRlib request call parameters.

    :param req_params: QSRlib request call parameters.
    :type req_params: dict
    :param kwargs: kwargs arguments.
    :return: QSR specific parameter settings.
    :rtype: dict
    """
    qsr_params = self.__qsr_params_defaults.copy()
    try:
        qsr_params["quantisation_factor"] = float(req_params["dynamic_args"][self._
        ↪unique_id]["quantisation_factor"])
    except (KeyError, TypeError):
        try:
            qsr_params["quantisation_factor"] = float(req_params["dynamic_args"]["for_
            ↪all_qsrs"]["quantisation_factor"])
        except (TypeError, KeyError):
            pass
    return qsr_params
```

---

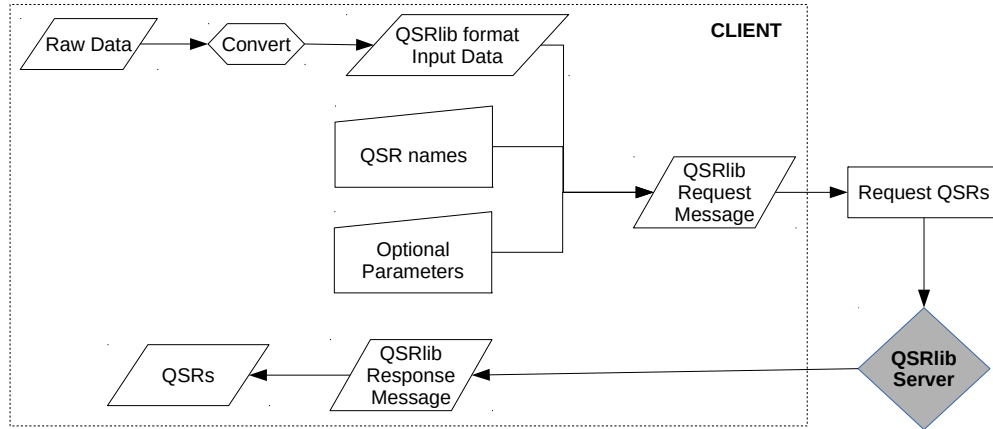
**Note:** Make sure that the QSR namespace **has precedence** over the global *'for\_all\_qsrs'* one.

---

## Software Architecture

### General overview

QSRlib is based on a client-server architecture implemented in python 2.7 although measures for compatibility with 3.x have been adopted. Furthermore, the library is seamlessly exposed to *ROS*, via a provided interface. The following figures presents a flowchart with the main step processes for computing QSRs via the library. Raw data first needs to be converted into the common input data format of QSRlib, which represents a timeseries of the states of the perceived objects, such Cartesian position and rotation, size of the object in each dimension, and allows other custom information about the objects to be kept on a per QSR-need basis. Utility functions are provided that allow easy conversion of the raw data to this standard input data structure. This input data structure, the names of the requested QSRs to be computed and other options that control their behaviours are used to create a request message to the QSRlib server, which upon computation returns a response message that includes the computed QSRs as an output data structure similar to the input one, i.e. a timeseries of the QSRs between the objects, as well as other information. This was explained in detail in the *for users* section.



The following tree shows the list of the main packages and classes that provide the key functionalities.

```

src/
├── qsrlib: Provides the client-server architecture
│   ├── QSRLib: Provides the server side functionalities
├── qsrlib_io: Provides the standard IO data structures
│   ├── QSRLib_Request_Message: The input to the server request
│   ├── QSRLib_Response_Message: The return response from the server
│   ├── World_Trace: Standard input format that QSRs are computed upon
│   └── World_QSR_Trace: Standard output format that holds the computed QSRs from a World_Trace
├── qsrlib_qsr: Provides the implementations of the QSRs
│   └── QSR classes: Each QSR is implemented as a separate class inheriting from one of the standard prototypes
├── qsrlib_qstag: Provides spatio-temporal graph representations
│   └── Activity_Graph: Implements a spatio-temporal graph representation for a timeseries of QSRs
├── qsrlib_ros: Provides the ROS client module
└── qsrlib_utils: Provides common utilities used by the other packages

```

## Packages and classes

### QSRLib class

QSRLib
-qsrs_registry: dict
+__init__(help:bool=False)
+request_qsr(req_msg:QSRLib_Request_Message): QSRLib_Response_Message
+help()

The `QSRLib` class is responsible for handling the requests via the `request_qsr` method, which takes a `QSRLib_Request_Message` object as an argument. It also holds a registry of the QSRs included in the library through a dictionary whose keys are the unique names of the QSRs and values are class instantiations of the corresponding QSR classes.

## Request message class

QSRLib_Request_Message
+which_qsr: str or list of str +input_data: World_Trace +dynamic_args: dict +made_at: datetime
+__init__(which_qsr:str or list of str,input_data:World_Trace, dynamic_args:dict={},req_made_at:datetime=None)

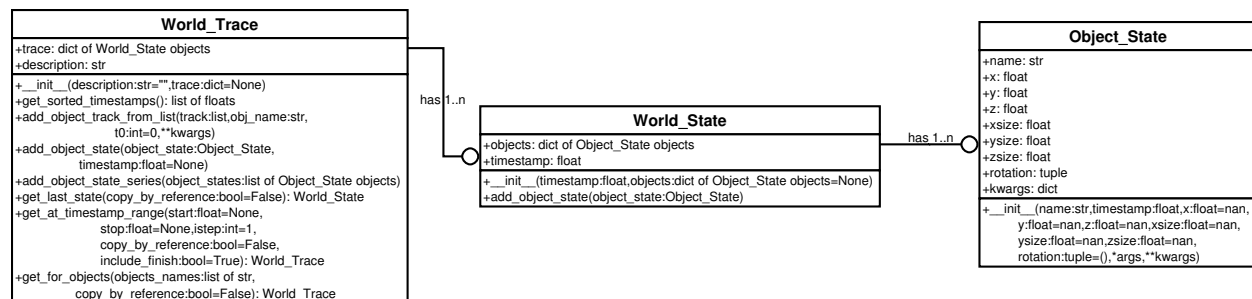
The information needed for QSRLib to process a request is packed in the `QSRLib_Request_Message` class. The minimum information needed is the input data (*input\_data*) in the format of a [World\\_Trace](#) object and which QSR(s) are to be computed (*which\_qsr*) in the form of a unique string QSR identifier for computing a single QSR, or a list of string identifiers for multiple ones. Optionally, it is possible to change the default behaviours of the requested QSRs by passing a dictionary of appropriate values in the *dynamic\_args* argument.

## Response message class

QSRLib_Response_Message
+qsrs: World_QSR_Trace +qstag: Activity_Graph +req_made_at: datetime +req_received_at: datetime +req_finished_at: datetime
+__init__(qsrs:World_QSR_Trace,qstag:Activity_Graph, req_made_at:datetime,req_received_at:datetime, req_finished_at:datetime)

The information returned by QSRLib is an object of the class `QSRLib_Request_Message`, which mainly consists of the computed QSRs in the *qsrs* member and is a [World\\_QSR\\_Trace](#) object. If requested, a graph representation of QSRs, which contains additional temporal information about them is also returned in the *qstag* member.

## Input data structure classes



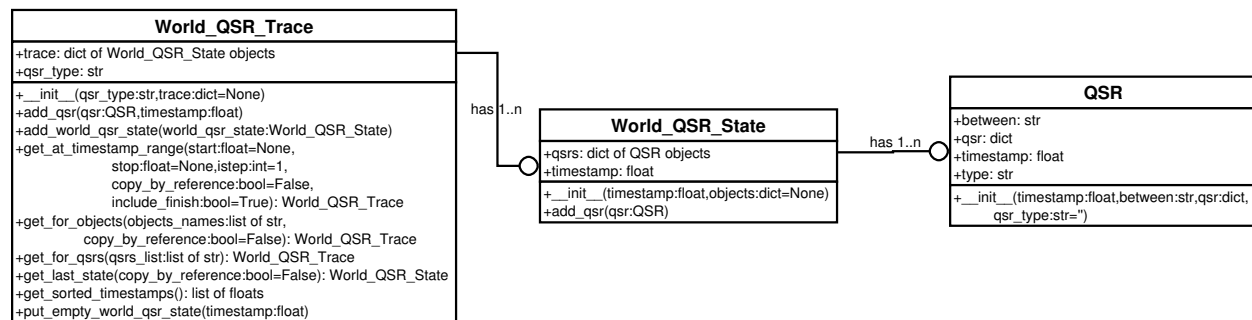
QSRs usually require input Cartesian poses of some objects (e.g. TPCC and distance-based), size of the objects as they work with regions (e.g. RCC and RA), time-series of poses (e.g. QTC). As such, a common and complete representation is needed in order to be able to re-use the data easily and transparently with a number of different QSRs.

For this reason, QSRLib uses its own input format, which is an object of the [World\\_Trace](#) class. This allows to re-use the input data, once the raw data are converted into this standard input format, without the need to do each time

specific pre-processing depending on the QSRs' requirements. A further advantage is that developers of new QSRs can expect that the input will always have the same structure.

The variable that holds the objects data is the *World\_Trace.trace* member, which is a python dictionary with keys being float timestamps and values being objects of the class *World\_State*. The *World\_State* class describes the state of the world at one particular time. Its main members are *timestamp* which is a float variable representing the time of this world state and is the same as the corresponding key in *World\_Trace.trace* dictionary, and, *objects* which holds the information about the objects. Like *trace*, *objects* is a dictionary with keys being the unique name of the object and values being objects of the class *Object\_State*. Finally, an *Object\_State* object holds the information about an object in the world at that particular timestamp. *Object\_State* has already members for the most common spatial information about an object, such as coordinates, size and rotation, and allows dynamic expandability if needed by a QSR via dynamic arguments in its constructor.

## Output data structure class



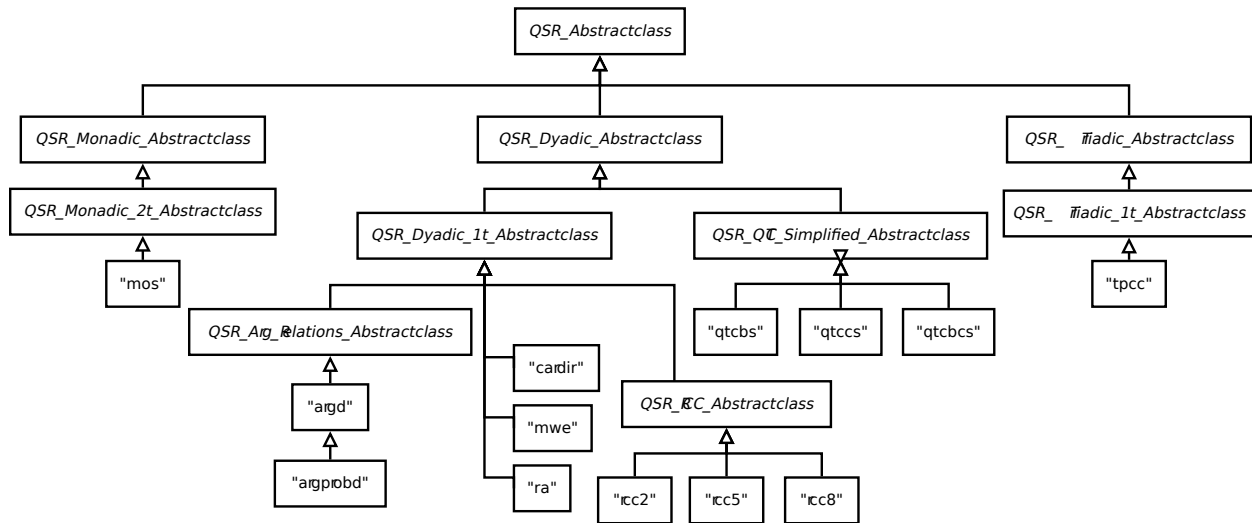
QSRs are commonly represented symbolically, for example *RCC8* relations are denoted as 'dc' for 'disconnected', 'po' for 'partially overlapping', 'eq' for 'is equal to', etc. The output of QSRLib is in a standard format similar to the input one. It is an object of the class *World\_QSR\_Trace*. The main member is *trace* which is a dictionary where typically with the exception of specific QSRs (e.g. validated QTC series) the keys are the same timestamps as in the *World\_Trace.trace* dictionary, and the values are objects of *World\_QSR\_State*. A *World\_QSR\_State* object holds the QSRs at a particular time in the form of a dictionary, called *qsrs*, which has as keys unique string identifiers obtained from the object(s), and values are objects of the class *QSR*. The main member of a *QSR* object is a dictionary, called *qsr*, that has as keys the unique names of the QSRs and values the corresponding computed QSR strings.

## QSR classes

Each QSR is implemented in its own class which inherits from one of the pre-defined abstract prototype classes. The lower level, with respect to inheritance hierarchy, prototypes aim to make the implementation of new QSRs as quick and easy as possible by providing interfaces that hide most of the common QSRLib backend code. Higher level prototypes provide incremental freedom at the cost of writing more code, with the top level abstract class giving complete flexibility to implement any type of QSR.

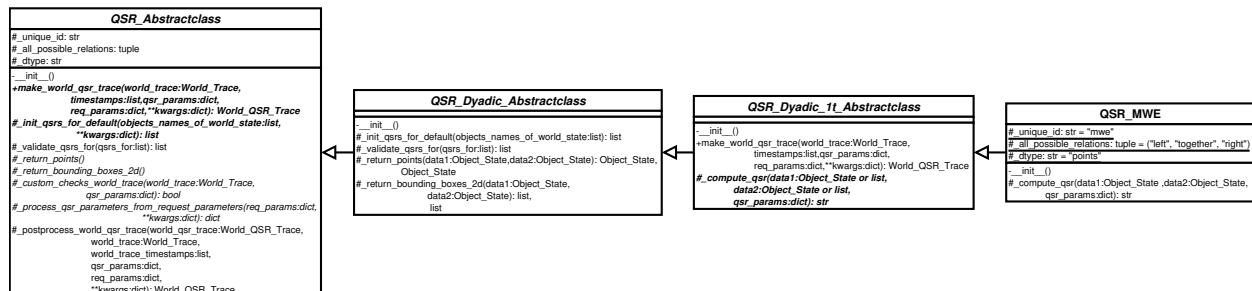
The following diagram shows a sample of the existing QSRs and their inheritance hierarchy.





Typically a QSR class should not need to inherit directly from the top level prototype (*QSR\_Abstractclass*). Level 2 abstract classes specify generic prototypes for computing QSRs over a single object (*QSR\_Monadic\_Abstractclass*), a pair of objects (*QSR\_Dyadic\_Abstractclass*) or three objects (*QSR\_Triadic\_Abstractclass*). If a new QSR requires four objects or more then it can inherit directly from the top level (*QSR\_Abstractclass*). Alternatively, it can firstly implement a level-2 abstract class in a similar manner to the others (and optionally a level-3 also), and inherit directly from it; this is the recommended approach. Level-3 abstract classes are common time-specific special cases. For example, *QSR\_Monadic\_2t\_Abstractclass* implements the interface for QSRs that require input data of a single object over two different time points; *QSR\_Dyadic\_1t\_Abstractclass* requires input data from two different objects for a single time point, etc.

A specific example of a QSR inheritance is shown in the following UML diagram.





## CHAPTER 6

---

### License

---

The MIT License (MIT)

Copyright (c) 2014 STRANDS <http://strands-project.eu>

Permission is hereby granted, free of charge, to any person obtaining a copy of this software and associated documentation files (the “Software”), to deal in the Software without restriction, including without limitation the rights to use, copy, modify, merge, publish, distribute, sublicense, and/or sell copies of the Software, and to permit persons to whom the Software is furnished to do so, subject to the following conditions:

The above copyright notice and this permission notice shall be included in all copies or substantial portions of the Software.

THE SOFTWARE IS PROVIDED “AS IS”, WITHOUT WARRANTY OF ANY KIND, EXPRESS OR IMPLIED, INCLUDING BUT NOT LIMITED TO THE WARRANTIES OF MERCHANTABILITY, FITNESS FOR A PARTICULAR PURPOSE AND NONINFRINGEMENT. IN NO EVENT SHALL THE AUTHORS OR COPYRIGHT HOLDERS BE LIABLE FOR ANY CLAIM, DAMAGES OR OTHER LIABILITY, WHETHER IN AN ACTION OF CONTRACT, TORT OR OTHERWISE, ARISING FROM, OUT OF OR IN CONNECTION WITH THE SOFTWARE OR THE USE OR OTHER DEALINGS IN THE SOFTWARE.



## CHAPTER 7

---

### People

---

- Yiannis Gatsoulis <y.gatsoulis@leeds.ac.uk>, University of Leeds
- Christian Dondrup <cdondrup@lincoln.ac.uk>, University of Lincoln
- Chris Burbridge <c.j.c.burbridge@cs.bham.ac.uk>, University of Birmingham
- Peter Lightbody <pet1330@gmail.com>, University of Lincoln
- Paul Duckworth <scpd@leeds.ac.uk>, University of Leeds
- Muhannad Alomari <scmara@leeds.ac.uk>, University of Leeds
- Marc Hanheide <marc@hanheide.net>, University of Lincoln
- Nick Hawes <n.a.hawes@cs.bham.ac.uk>, University of Birmingham
- Tony Cohn <a.g.cogn@leeds.ac.uk>, University of Leeds

We would like to gratefully acknowledge the financial support of the EC under FP7 project STRANDS, 600623.



### qsrlib package

#### Submodules

qsrlib.qsrlib module

#### Module contents

### qsrlib\_io package

#### Submodules

qsrlib\_io.world\_trace module

**class** qsrlib\_io.world\_trace.**Object\_State** (*name, timestamp, x=nan, y=nan, z=nan, xsize=nan, ysize=nan, zsize=nan, rotation=(), \*args, \*\*kwargs*)

Bases: object

Data class structure that is holding various information about an object.

**args = None**  
Optional args.

**kwargs = None**  
Optional kwargs.

**name = None**  
str: Name of the object.

**return\_bounding\_box\_2d** (*xsize\_minimal=0, ysize\_minimal=0*)  
Compute the 2D bounding box of the object.

#### Parameters

- **xsize\_minimal** (*positive int or float*) – If object has no x-size (i.e. a point) then compute bounding box based on this minimal x-size.
- **ysize\_minimal** (*positive int or float*) – If object has no y-size (i.e. a point) then compute bounding box based on this minimal y-size.

**Returns** The 2D coordinates of the first (closest to origin) and third (farthest from origin) corners of the bounding box.

**Return type** list of 4 int or float

#### **rotation**

tuple or list of float: Rotation of the object in roll-pitch-yaw form (r,p,y) or quaternion (x,y,z,w) one.

#### **timestamp = None**

float: Timestamp of the object state, which matches the corresponding key *t* in *World\_Trace.trace[t]*.

#### **x = None**

int or float: x-coordinate of the center point.

#### **xsize**

positive int or float: Total x-size.

#### **y = None**

int or float: y-coordinate of the center point.

#### **ysize**

positive int or float: Total y-size.

#### **z = None**

int or float: z-coordinate of the center point.

#### **zsize**

positive int or float: Total z-size.

**class** qsrllib\_io.world\_trace.**World\_State** (*timestamp, objects=None*)

Bases: object

Data class structure that is holding various information about the world at a particular time.

**add\_object\_state** (*object\_state*)

Add/Overwrite an object state.

**Parameters** **object\_state** (*Object\_State*) – Object state to be added in the world state.

#### **objects = None**

dict: Holds the state of the objects that exist in this world state, i.e. a dict of objects of type *Object\_State* with the keys being the objects names.

#### **timestamp = None**

float: Timestamp of the object, which matches the corresponding key *t* in *World\_Trace.trace[t]*.

**class** qsrllib\_io.world\_trace.**World\_Trace** (*description='', trace=None*)

Bases: object

Data class structure that is holding a time series of the world states.

**add\_object\_state** (*object\_state, timestamp=None*)

Add/Overwrite an *Object\_State* object.

#### Parameters

- **object\_state** (*Object\_State*) – The object state.



- **timestamp** (*int or float*) – The timestamp where the object state is to be inserted, if not given it is added in the timestamp of the object state.

**add\_object\_state\_series** (*object\_states*)

Add a series of object states.

**Parameters** **object\_states** (*list or tuple*) – The object states, i.e. a list of *Object\_State* objects.

**add\_object\_track\_from\_list** (*track, obj\_name, t0=0, \*\*kwargs*)

Add the objects data to the world\_trace from a list of values.

It is capable of handling 2D and 3D points, 2D and 3D bounding boxes.

Basically:

- 2D points: tuples have length of 2 (x, y).
- 3D points: tuples have length of 3 (x, y, z).
- 2D bounding boxes: tuples have length of 4 (x, y, xsize, y\_size).
- 3D bounding boxes: tuples have length of 6 (x, y, z, xsize, ysize, zsize).

#### Parameters

- **track** (*list or tuple of list(s) or tuple(s)*) – List of tuples of data.
- **obj\_name** (*str*) – Name of the object.
- **t0** (*int or float*) – First timestamp to offset timestamps.
- **kwargs** – kwargs arguments.

**description = None**

str: Optional description of the world.

**get\_at\_timestamp\_range** (*start=None, stop=None, istep=1, copy\_by\_reference=False, include\_finish=True*)

Return a subsample between start and stop timestamps.

#### Parameters

- **start** (*int or float*) – Start timestamp.
- **stop** (*int or float*) – Finish timestamp. If empty then stop is set to the last timestamp.
- **istep** (*int*) – subsample based on step measured in timestamps list index
- **copy\_by\_reference** (*bool*) – Return a copy or by reference.
- **include\_finish** (*bool*) – Whether to include or not the world state at the stop timestamp.

**Returns** Subsample between start and stop.

**Return type** *World\_Trace*

**get\_for\_objects** (*objects\_names, copy\_by\_reference=False*)

Return a subsample for requested objects.

#### Parameters

- **objects\_names** (*list or tuple of str*) – Requested objects names.
- **copy\_by\_reference** (*bool*) – Return a copy or by reference.

**Returns** Subsample for the requested objects.

**Return type** *World\_Trace*

**get\_last\_state** (*copy\_by\_reference=False*)

Get the last world state.

**Parameters** **copy\_by\_reference** (*bool*) – Return a copy or by reference.

**Returns** The last state in *self.trace*.

**Return type** *World\_State*

**get\_sorted\_timestamps** ()

Return a sorted list of the timestamps.

**Returns** Sorted list of the timestamps.

**Return type** list

**trace = None**

dict: Time series of world states, i.e. a dict of objects of type *World\_State* with the keys being the timestamps.

## qsrlib\_io.world\_qsr\_trace module

**class** qsrlib\_io.world\_qsr\_trace.**QSR** (*timestamp, between, qsr, qsr\_type=''*)

Bases: object

Data class structure that is holding the QSR and other related information.

**between = None**

str: For which object(s) is the QSR for. Multiple objects are comma separated, e.g. “o1,o2”.

**qsr = None**

dict: QSR value(s). It is a dictionary where the keys are the unique names of each QSR and the values are the QSR values as strings.

**timestamp = None**

float: Timestamp of the QSR, which usually matches the corresponding key *t* in *World\_QSR\_Trace.trace[t]*.

**type = None**

str: Name of the QSR. For multiple QSRs it is usually a sorted comma separated string.

**class** qsrlib\_io.world\_qsr\_trace.**World\_QSR\_State** (*timestamp, qsrs=None*)

Bases: object

Data class structure that is holding various information about the QSR world at a particular time.

**add\_qsr** (*qsr*)

Add/Overwrite a QSR object to the state.

**Parameters** **qsr** (*QSR*) – QSR to be added in the world QSR state.

**qsrs = None**

dict: Holds the QSRs that exist in this world QSR state, i.e. a dict of objects of type QSR with the keys being the object(s) names that these QSR are for.

**timestamp = None**

float: Timestamp of the state, which matches the corresponding key *t* in *World\_QSR\_Trace.trace[t]*.

**class** `qsrllib_io.world_qsr_trace.World_QSR_Trace` (*qsr\_type*, *trace=None*)

Bases: `object`

Data class structure that is holding a time series of the world QSR states.

**add\_qsr** (*qsr*, *timestamp*)

Add/Overwrite a QSR at timestamp.

**Parameters**

- **qsr** (*QSR*) – QSR object to be added.
- **timestamp** (*float*) – Timestamp of the QSR.

**add\_world\_qsr\_state** (*world\_qsr\_state*)

Add/Overwrite a world QSR state.

**Parameters** **world\_qsr\_state** (*World\_QSR\_State*) – World QSR state to be added.

**get\_at\_timestamp\_range** (*start=None*, *stop=None*, *istep=1*, *copy\_by\_reference=False*, *include\_finish=True*)

Return a subsample between start and stop timestamps.

**Parameters**

- **start** (*int or float*) – Sstart timestamp.
- **stop** (*int or float*) – Finish timestamp. If empty then stop is set to the last timestamp.
- **istep** (*int*) – subsample based on istep measured in timestamps list index
- **copy\_by\_reference** (*bool*) – Return a copy or by reference.
- **include\_finish** (*bool*) – Whether to include or not the world state at the stop timestamp.

**Returns** Subsample between start and stop.

**Return type** *World\_QSR\_Trace*

**get\_for\_objects** (*objects\_names*, *copy\_by\_reference=False*)

Return a subsample for requested objects.

**Parameters**

- **objects\_names** (*list or tuple of str*) – Requested objects names.
- **copy\_by\_reference** (*bool*) – Return a copy or by reference.

**Returns** Subsample for the requested objects.

**Return type** *World\_QSR\_Trace*

**get\_for\_qsr**s (*qsrs\_list*)

Return a subsample for requested QSRs only.

**Parameters** **qsrs\_list** (*list of str*) – List of requested QSRs.

**Returns** Subsample for the requested QSRs.

**Return type** *World\_QSR\_Trace*

**get\_last\_state** (*copy\_by\_reference=False*)

Get the last world QSR state.

**Parameters** **copy\_by\_reference** (*bool*) – Return a copy or by reference.

**Returns** Last world QSR state in *self.trace*.

**Return type** *World\_QSR\_State*

**get\_sorted\_timestamps** ()

Return a sorted list of the timestamps.

**Returns** Sorted list of the timestamps.

**Return type** list of floats

**put\_empty\_world\_qsr\_state** (*timestamp*)

Put an empty *World\_QSR\_State* object at timestamp.

**Parameters** **timestamp** (*float*) – Timestamp of where to add an empty *World\_QSR\_State*

**Returns**

**qsr\_type** = None

str: Name of the QSR. For multiple QSRs it is usually a sorted comma separated string.

**trace** = None

dict: Time series of world QSR states, i.e. a dict of objects of type *World\_QSR\_State* with the keys being the timestamps.

## Module contents

### qsrlib\_qsrs package

#### Submodules

##### qsrlib\_qsrs.qsr\_abstractclass module

**class** qsrlib\_qsrs.qsr\_abstractclass.**QSR\_Abstractclass**

Bases: object

Root abstract class of the QSR implementators.

##### Abstract properties

- **\_unique\_id** (*str*): Unique identifier of a QSR.
- **\_all\_possible\_relations** (*tuple*): All possible relations of a QSR.
- **\_dtype** (*str*): Kind of data the QSR operates with, see self.\_dtype\_map for possible values.

##### Members

- **\_dtype\_map** (*dict*): Mapping of \_dtype to methods. It contains:
  - “points”: self.\_return\_points
  - “bounding\_boxes”: self.\_return\_bounding\_boxes\_2d
  - “bounding\_boxes\_2d”: self.\_return\_bounding\_boxes\_2d

**all\_possible\_relations**

Getter for all the possible relations of a QSR.

**Returns** *self.\_all\_possible\_relations*

**Return type** tuple

**get\_qsr** (*\*\*req\_params*)

Compute the QSRs.

This method is called from QSRlib so no need to call it directly from anywhere else.

**Parameters** *req\_params* (*dict*) – Request parameters.

**Returns** Computed world qsr trace.

**Return type** *World\_QSR\_Trace*

**make\_world\_qsr\_trace** (*world\_trace*, *timestamps*, *qsr\_params*, *req\_params*, *\*\*kwargs*)

The main function that generates the world QSR trace.

- QSR classes inheriting from the general purpose meta-abstract classes (e.g. *QSR\_Monadic\_Abstractclass*, *QSR\_Dyadic\_Abstractclass*, etc.) need to provide this function.
- When inheriting from one of the special case meta-abstract classes (e.g. *QSR\_Monadic\_2t\_Abstractclass*, *QSR\_Dyadic\_1t\_Abstractclass*, etc.) then usually there is no need to do so; check with the documentation of these special cases to see if they already implement one.

**Parameters**

- **world\_trace** (*World\_Trace*) – Input data.
- **timestamps** (*list*) – List of sorted timestamps of *world\_trace*.
- **qsr\_params** (*dict*) – QSR specific parameters passed in *dynamic\_args*.
- **dynamic\_args** (*dict*) – Dynamic arguments passed with the request.
- **kwargs** – kwargs arguments.

**Returns** Computed world QSR trace.

**Return type** *World\_QSR\_Trace*

**unique\_id**

Getter for the unique identifier of a QSR.

**Returns** *self.unique\_id*

**Return type** str

### qsrlib\_qsr.qsr\_arg\_prob\_relations\_distance module

**class** qsrlib\_qsr.qsr\_arg\_prob\_relations\_distance.**QSR\_Arg\_Prob\_Relations\_Distance**

Bases: *qsrlib\_qsr.qsr\_arg\_relations\_distance.QSR\_Arg\_Relations\_Distance*

Probabilistic ard-distances.

**Values of the abstract properties**

- **\_unique\_id** = “argprobd”
- **\_all\_possible\_relations** = depends on what user has passed
- **\_dtype** = “points”

**QSR Parameters** (for *dynamic\_args*)

- ‘**qsr\_relations\_and\_values**’: A dictionary with keys being the relations labels and values

See also:

For further details, refer to its [description](#).

**allowed\_value\_types** = None

tuple of datatypes: ?

**value\_sort\_key** = None

?

### qsrlib\_qsr.qsr\_arg\_relations\_abstractclass module

**class** qsrlib\_qsr.qsr\_arg\_relations\_abstractclass.QSR\_Arg\_Relations\_Abstractclass

Bases: [qsrlib\\_qsr.qsr\\_dyadic\\_abstractclass.QSR\\_Dyadic\\_1t\\_Abstractclass](#)

Abstract class of argument relations.

**all\_possible\_values** = None

tuple: List of distance thresholds from *qsr\_relations\_and\_values*, corresponding to the order of *self.all\_possible\_relations*.

**allowed\_value\_types** = None

tuple: Allowed types of the thresholds.

**qsr\_relations\_and\_values** = None

dict: Holds the passed *qsr\_relations\_and\_values* dict in *dynamic\_args*.

**value\_sort\_key** = None

type depends on implementation: The method that the QSR labels are sorted based on their values.

### qsrlib\_qsr.qsr\_arg\_relations\_distance module

**class** qsrlib\_qsr.qsr\_arg\_relations\_distance.QSR\_Arg\_Relations\_Distance

Bases: [qsrlib\\_qsr.qsr\\_arg\\_relations\\_abstractclass.QSR\\_Arg\\_Relations\\_Abstractclass](#)

Argument distance relations.

---

**Note:** The relations are defined on the intervals of distance thresholds  $[d_k, d_{k+1})$ .

---

#### Values of the abstract properties

- **\_unique\_id** = “argd”
- **\_all\_possible\_relations** = depends on what user has passed
- **\_dtype** = “points”

#### QSR specific *dynamic\_args*

- **‘qsr\_relations\_and\_values’**: A dictionary with keys being the relations labels and values the distance thresholds as an int or a float.

See also:

For further details, refer to its [description](#).

**allowed\_value\_types** = None

tuple: distance thresholds can only be int or float

**value\_sort\_key = None**  
operator.itemgetter: Sort keys/values by threshold value.

### qsrllib\_qsr.qsr\_cardinal\_direction module

**class** qsrllib\_qsr.qsr\_cardinal\_direction.**QSR\_Cardinal\_Direction**  
Bases: *qsrllib\_qsr.qsr\_dyadic\_abstractclass.QSR\_Dyadic\_1t\_Abstractclass*

Cardinal direction relations.

Values of the abstract properties

- **\_unique\_id** = “cardir”
- **\_all\_possible\_relations** = (“n”, “ne”, “e”, “se”, “s”, “sw”, “w”, “nw”, “eq”)
- **\_dtype** = “bounding\_boxes\_2d”

Some explanation about the QSR or better link to a separate webpage explaining it. Maybe a reference if it exists.

### qsrllib\_qsr.qsr\_dyadic\_abstractclass module

**class** qsrllib\_qsr.qsr\_dyadic\_abstractclass.**QSR\_Dyadic\_1t\_Abstractclass**  
Bases: *qsrllib\_qsr.qsr\_dyadic\_abstractclass.QSR\_Dyadic\_Abstractclass*

Special case abstract class of dyadic QSRs. Works with dyadic QSRs that require data over one timestamp.

**make\_world\_qsr\_trace** (*world\_trace*, *timestamps*, *qsr\_params*, *req\_params*, *\*\*kwargs*)  
Compute the world QSR trace from the arguments.

**Parameters**

- **world\_trace** (*World\_Trace*) – Input data.
- **timestamps** (*list*) – List of sorted timestamps of *world\_trace*.
- **qsr\_params** (*dict*) – QSR specific parameters passed in *dynamic\_args*.
- **req\_params** (*dict*) – Request parameters.
- **kwargs** – kwargs arguments.

**Returns** Computed world QSR trace.

**Return type** *World\_QSR\_Trace*

**class** qsrllib\_qsr.qsr\_dyadic\_abstractclass.**QSR\_Dyadic\_Abstractclass**  
Bases: *qsrllib\_qsr.qsr\_abstractclass.QSR\_Abstractclass*

Abstract class of dyadic QSRs, i.e. QSRs that are computed over two objects.

### qsrllib\_qsr.qsr\_monadic\_abstractclass module

**class** qsrllib\_qsr.qsr\_monadic\_abstractclass.**QSR\_Monadic\_2t\_Abstractclass**  
Bases: *qsrllib\_qsr.qsr\_monadic\_abstractclass.QSR\_Monadic\_Abstractclass*

Special case abstract class of monadic QSRs. Works with monadic QSRs that require data over two timestamps.

**make\_world\_qsr\_trace** (*world\_trace*, *timestamps*, *qsr\_params*, *req\_params*, *\*\*kwargs*)  
Compute the world QSR trace from the arguments.

**Parameters**

- **world\_trace** (*World\_Trace*) – Input data.
- **timestamps** (*list*) – List of sorted timestamps of *world\_trace*.
- **qsr\_params** (*dict*) – QSR specific parameters passed in *dynamic\_args*.
- **req\_params** (*dict*) – Request parameters.
- **kwargs** – kwargs arguments.

**Returns** Computed world QSR trace.

**Return type** *World\_QSR\_Trace*

**class** `qsrllib_qsrs.qsr_monadic_abstractclass.QSR_Monadic_Abstractclass`

Bases: `qsrllib_qsrs.qsr_abstractclass.QSR_Abstractclass`

Abstract class of monadic QSRs, i.e. QSRs that are computed over a single object.

**qsrllib\_qsrs.qsr\_moving\_or\_stationary module**

**class** `qsrllib_qsrs.qsr_moving_or_stationary.QSR_Moving_or_Stationary`

Bases: `qsrllib_qsrs.qsr_monadic_abstractclass.QSR_Monadic_2t_Abstractclass`

Computes moving or stationary relations.

**Values of the abstract properties**

- **\_unique\_id** = “mos”
- **\_all\_possible\_relations** = (“m”, “s”)
- **\_dtype** = “points”

**QSR specific *dynamic\_args***

- **‘quantisation\_factor’** (*float*) = 0.0: Threshold that determines minimal Euclidean distance to be considered as moving.

Some explanation about the QSR or better link to a separate webpage explaining it. Maybe a reference if it exists.

**qsrllib\_qsrs.qsr\_new\_mwe module**

**class** `qsrllib_qsrs.qsr_new_mwe.QSR_MWE`

Bases: `qsrllib_qsrs.qsr_dyadic_abstractclass.QSR_Dyadic_1t_Abstractclass`

Minimal Working Example (MWE) of making a new QSR.

**Values of the abstract properties**

- **\_unique\_id** = “mwe”
- **\_all\_possible\_relations** = (“left”, “together”, “right”)
- **\_dtype** = “points”

**See also:**

For further details about MWE, refer to its *description*.



### qsrlib\_qsrvs.qsr\_qtc\_b\_simplified module

**class** `qsrlib_qsrvs.qsr_qtc_b_simplified.QSR_QTC_B_Simplified`

Bases: `qsrlib_qsrvs.qsr_qtc_simplified_abstractclass.QSR_QTC_Simplified_Abstractclass`

QTCB simplified relations.

**Values of the abstract properties**

- `_unique_id` = “qtcbs”
- `_all_possible_relations` = ?
- `_dtype` = “points”

Some explanation about the QSR or better link to a separate webpage explaining it. Maybe a reference if it exists.

**qtc\_to\_output\_format** (*qtc*)

Return QTCBS specific from QTCCS.

**Parameters** `qtc` (*list or tuple*) – Full QTCC tuple [q1,q2,q4,q5].

**Returns** {“qtcbs”: “q1,q2”}

**Return type** dict

`qtc_type` = None

?

### qsrlib\_qsrvs.qsr\_qtc\_bc\_simplified module

**class** `qsrlib_qsrvs.qsr_qtc_bc_simplified.QSR_QTC_BC_Simplified`

Bases: `qsrlib_qsrvs.qsr_qtc_simplified_abstractclass.QSR_QTC_Simplified_Abstractclass`

QTCBC simplified relations.

**Values of the abstract properties**

- `_unique_id` = “qtcbs”
- `_all_possible_relations` = ?
- `_dtype` = “points”

Some explanation about the QSR or better link to a separate webpage explaining it. Maybe a reference if it exists.

**make\_world\_qsr\_trace** (*world\_trace, timestamps, qsr\_params, req\_params, \*\*kwargs*)

Compute the world QSR trace from the arguments.

**Parameters**

- `world_trace` (*World\_Trace*) – Input data.
- `timestamps` (*list*) – List of sorted timestamps of *world\_trace*.
- `qsr_params` (*dict*) – QSR specific parameters passed in *dynamic\_args*.
- `req_params` – Dynamic arguments passed with the request.
- `kwargs` – kwargs arguments.

**Returns** Computed world QSR trace.

**Return type** *World\_QSR\_Trace*

**qtc\_to\_output\_format** (*qtc*)

Overwrite this for the different QTC variants to select only the parts from the QTCCS tuple that you would like to return. Example for QTCBS: return *qtc*[0:2].

**Parameters** *qtc* (*list or tuple*) – Full QTCC tuple [q1,q2,q4,q5].

**Returns** {"qtcbs": "q1,q2,q4,q5"}

**Return type** dict

**qtc\_type** = None

str: QTC specific type.

## qsrlib\_qsrs.qsr\_qtc\_c\_simplified module

**class** qsrlib\_qsrs.qsr\_qtc\_c\_simplified.QSR\_QTC\_C\_Simplified

Bases: *qsrlib\_qsrs.qsr\_qtc\_simplified\_abstractclass.QSR\_QTC\_Simplified\_Abstractclass*

QTCB simplified relations.

**Values of the abstract properties**

- **\_unique\_id** = "qtccs"
- **\_all\_possible\_relations** = ?
- **\_dtype** = "points"

Some explanation about the QSR or better link to a separate webpage explaining it. Maybe a reference if it exists.

**qtc\_to\_output\_format** (*qtc*)

Return QTCCS.

**Parameters** *qtc* (*list or tuple*) – Full QTCC tuple [q1,q2,q4,q5].

**Returns** {"qtccs": "q1,q2,q4,q5"}

**Return type** dict

**qtc\_type** = None

str: QTC specific type.

## qsrlib\_qsrs.qsr\_qtc\_simplified\_abstractclass module

**class** qsrlib\_qsrs.qsr\_qtc\_simplified\_abstractclass.QSR\_QTC\_Simplified\_Abstractclass

Bases: *qsrlib\_qsrs.qsr\_dyadic\_abstractclass.QSR\_Dyadic\_Abstractclass*

QTCS abstract class.

**create\_qtc\_string** (*qtc*)

**make\_world\_qsr\_trace** (*world\_trace*, *timestamps*, *qsr\_params*, *req\_params*, *\*\*kwargs*)

Compute the world QSR trace from the arguments.

**Parameters**

- **world\_trace** (*World\_Trace*) – Input data.
- **timestamps** (*list*) – List of sorted timestamps of *world\_trace*.
- **qsr\_params** (*dict*) – QSR specific parameters passed in *dynamic\_args*.
- **req\_params** (*dict*) – Request parameters.

- **kwargs** – kwargs arguments.

**Returns** Computed world QSR trace.

**Return type** *World\_QSR\_Trace*

**qtc\_to\_output\_format** (*qtc*)

Overwrite this for the different QTC variants to select only the parts from the QTCC tuple that you would like to return. Example for QTCB: return qtc[0:2]

**Parameters** **qtc** – The full QTCC tuple [q1,q2,q4,q5]

**Returns** The part of the tuple you would to have as a result using create\_qtc\_string

**qtc\_type** = None

?

**return\_all\_possible\_state\_combinations** ()

Return all possible state combinations for the qtc\_type defined for this class instance.

**Returns** All possible state combinations.

**Return type**

- String representation as a list of possible tuples, or,
- Integer representation as a list of lists of possible tuples

**exception** `qsrlib_qsrs.qsr_qtc_simplified_abstractclass.QTCException`

Bases: `exceptions.Exception`

?

### qsrlib\_qsrs.qsr\_ra module

**class** `qsrlib_qsrs.qsr_ra.QSR_RA`

Bases: `qsrlib_qsrs.qsr_dyadic_abstractclass.QSR_Dyadic_1t_Abstractclass`

Rectangle Algebra.

**Members:**

- `_unique_id`: “ra”
- `_all_possible_relations`: (“<”, “>”, “m”, “mi”, “o”, “oi”, “s”, “si”, “d”, “di”, “f”, “fi”, “=”)
- `_dtype`: “bounding\_boxes”

**See also:**

For further details about RA, refer to its *description*.

### qsrlib\_qsrs.qsr\_rcc2 module

**class** `qsrlib_qsrs.qsr_rcc2.QSR_RCC2`

Bases: `qsrlib_qsrs.qsr_rcc_abstractclass.QSR_RCC_Abstractclass`

Symmetrical RCC2 relations.

**Values of the abstract properties**

- `_unique_id` = “rcc2”
- `_all_possible_relations` = (“dc”, “c”)

- `_dtype` = “bounding\_boxes\_2d”

**QSR specific *dynamic\_args***

- **‘quantisation\_factor’** (*float*) = 0.0: Threshold that determines whether two rectangle regions are disconnected.

**See also:**

For further details about RCC2, refer to its [description](#).

**qsrllib\_qsrs.qsr\_rcc3\_rectangle\_bounding\_boxes\_2d module**

**class** qsrllib\_qsrs.qsr\_rcc3\_rectangle\_bounding\_boxes\_2d.**QSR\_RCC3\_Rectangle\_Bounding\_Boxes\_2D**

Bases: [qsrllib\\_qsrs.qsr\\_rcc\\_abstractclass.QSR\\_RCC\\_Abstractclass](#)

Symmetrical RCC5 relations.

**Warning:** RCC3 relations symbols are under consideration and might change in the near future.

**Values of the abstract properties**

- `_unique_id` = “rcc3”
- `_all_possible_relations` = (“dc”, “po”, “o”)
- `_dtype` = “bounding\_boxes\_2d”

**QSR specific *dynamic\_args***

- **‘quantisation\_factor’** (*float*) = 0.0: Threshold that determines whether two rectangle regions are disconnected.

**See also:**

For further details about RCC3, refer to its [description](#).

**qsrllib\_qsrs.qsr\_rcc4 module**

**class** qsrllib\_qsrs.qsr\_rcc4.**QSR\_RCC4**

Bases: [qsrllib\\_qsrs.qsr\\_rcc\\_abstractclass.QSR\\_RCC\\_Abstractclass](#)

Symmetrical RCC4 relations.

**Values of the abstract properties**

- `_unique_id` = “rcc4”
- `_all_possible_relations` = (“dc”, “po”, “pp”, “ppi”)
- `_dtype` = “bounding\_boxes\_2d”

**QSR specific *dynamic\_args***

- **‘quantisation\_factor’** (*float*) = 0.0: Threshold that determines whether two rectangle regions are disconnected.

**See also:**

For further details about RCC4, refer to its [description](#).

### qsrllib\_qsrs.qsr\_rcc5 module

**class** qsrllib\_qsrs.qsr\_rcc5.QSR\_RCC5

Bases: `qsrllib_qsrs.qsr_rcc_abstractclass.QSR_RCC_Abstractclass`

Symmetrical RCC5 relations.

#### Values of the abstract properties

- `_unique_id` = “rcc5”
- `_all_possible_relations` = (“dr”, “po”, “pp”, “ppi”, “eq”)
- `_dtype` = “bounding\_boxes\_2d”

#### QSR specific *dynamic\_args*

- `‘quantisation_factor’` (*float*) = 0.0: Threshold that determines whether two rectangle regions are disconnected.

#### See also:

For further details about RCC5, refer to its [description](#).

### qsrllib\_qsrs.qsr\_rcc8 module

**class** qsrllib\_qsrs.qsr\_rcc8.QSR\_RCC8

Bases: `qsrllib_qsrs.qsr_rcc_abstractclass.QSR_RCC_Abstractclass`

Symmetrical RCC8 relations.

#### Values of the abstract properties

- `_unique_id` = “rcc8”
- `_all_possible_relations` = (“dc”, “ec”, “po”, “eq”, “tpp”, “ntpp”, “tpi”, “ntpi”)
- `_dtype` = “bounding\_boxes\_2d”

#### QSR specific *dynamic\_args*

- `‘quantisation_factor’` (*float*) = 0.0: Threshold that determines whether two rectangle regions are disconnected.

#### See also:

For further details about RCC8, refer to its [description](#).

### qsrllib\_qsrs.qsr\_rcc\_abstractclass module

**class** qsrllib\_qsrs.qsr\_rcc\_abstractclass.QSR\_RCC\_Abstractclass

Bases: `qsrllib_qsrs.qsr_dyadic_abstractclass.QSR_Dyadic_1t_Abstractclass`

Abstract class of RCC relations.

#### Values of the abstract properties

- `_unique_id` = defined by the RCC variant.
- `_all_possible_relations` = defined by the RCC variant.
- `_dtype` = “bounding\_boxes\_2d”

#### QSR specific *dynamic\_args*

- **quantisation\_factor** (*float*) = 0.0: Threshold that determines whether two rectangle regions are disconnected.

### qsrlib\_qsrs.qsr\_tpcc module

**class** qsrlib\_qsrs.qsr\_tpcc.**QSR\_TPCC**

Bases: `qsrlib_qsrs.qsr_triadic_abstractclass.QSR_Triadic_1t_Abstractclass`

TPCC QSRs.

**See also:**

For further details about TPCC, refer to its *description*.

### qsrlib\_qsrs.qsr\_triadic\_abstractclass module

**class** qsrlib\_qsrs.qsr\_triadic\_abstractclass.**QSR\_Triadic\_1t\_Abstractclass**

Bases: `qsrlib_qsrs.qsr_triadic_abstractclass.QSR_Triadic_Abstractclass`

Special case abstract class of triadic QSRs. Works with triadic QSRs that require data over one timestamp.

**make\_world\_qsr\_trace** (*world\_trace*, *timestamps*, *qsr\_params*, *req\_params*, *\*\*kwargs*)

Compute the world QSR trace from the arguments.

#### Parameters

- **world\_trace** (*World\_Trace*) – Input data.
- **timestamps** (*list*) – List of sorted timestamps of *world\_trace*.
- **qsr\_params** (*dict*) – QSR specific parameters passed in *dynamic\_args*.
- **req\_params** (*dict*) – Request parameters.
- **kwargs** – kwargs arguments.

**Returns** Computed world QSR trace.

**Return type** *World\_QSR\_Trace*

**class** qsrlib\_qsrs.qsr\_triadic\_abstractclass.**QSR\_Triadic\_Abstractclass**

Bases: `qsrlib_qsrs.qsr_abstractclass.QSR_Abstractclass`

Abstract class of triadic QSRs, i.e. QSRs that are computed over three objects.

## Module contents

### qsrlib\_qstag package

#### Submodules

qsrlib\_qstag.qsr\_episodes module

qsrlib\_qstag.qstag module

Qualitative Spatio-Temporal Activity Graph module

```
class qsrlib_qstag.qstag.Activity_Graph(world, world_qsr, object_types={}, params={})
```

Activity Graph class: Lower level is a set of only nodes of type 'object'. Middle level nodes are only of type 'spatial\_relation'. Top level nodes are only of type 'temporal\_relation'.

Accepts a QSRLib.World\_Trace and QSRLib.QSR\_World\_Trace as input.

**abstract\_graph**  
 Getter.  
**Returns** *self.abstract\_graph*  
**Return type** `igraph.Graph`

**abstract\_object\_nodes**  
 Getter.  
**Returns** *object\_nodes* from *abstract\_graph*  
**Return type** `list`

**episodes**  
 Getter.  
**Returns** *self.\_\_episodes*  
**Return type** `list`

**static get\_objects\_types** (*objects\_types, world*)  
 Generates a dictionary of object name and object type pairs Using both the *dynamic\_args* dictionary where *key = objects\_types*, and the **\*\*kwargs** value [*object\_type*] in the World Trace object

**Parameters**

- **objects\_types** (*dictionary*) – Uses the *dynamic\_args* dictionary where *key = objects\_types* if provided
- **world** (*World\_Trace*) – Otherwise, looks at the **\*\*kwargs** value [*object\_type*] in the World Trace object

**Returns** A dictionary with the object name as keys and the generic object type as value.  
**Return type** `dict`

**graphlets = None**  
 Creates a Graphlets object containing lists of, unique graphlets, hashes and histogram of graphlets.

**histogram**  
 Getter.  
**Returns** *self.\_\_histogram*  
**Return type** `dict`

**object\_nodes**  
 Getter.  
**Returns** *object\_nodes*  
**Return type** `list`

**spatial\_nodes**  
 Getter.  
**Returns** *spatial\_nodes*  
**Return type** `list`

**spatial\_obj\_edges**

Getter.

**Returns** *self.\_\_spatial\_obj\_edges*

**Return type** list

**temp\_spatial\_edges**

Getter.

**Returns** *self.\_\_temp\_spatial\_edges*

**Return type** list

**temporal\_nodes**

Getter.

**Returns** *temporal\_nodes*

**Return type** list

**class** `qsrlib_qstag.qstag.Graphlets` (*episodes, params, object\_types*)

Graphlet class: Minimal subgraphs of the same structure as the Activity Graph.

**code\_book = None**

list: The list of graphlet hashes (zip with histogram for count of each).

**graphlets = None**

dict: dictionary of the graphlet hash as key, and the iGraph object as value.

**histogram = None**

list: The list of graphlet counts (zip with codebook for a hash of each, and check graphlets for the iGraph).

`qsrlib_qstag.qstag.get_graph` (*episodes, object\_types={}*)

Generates a graph from a set of input episode QSRs.

**Parameters**

- **episodes** (*list*) – list of episodes, where one episode = [[obj\_list], {QSR dict}, (start, end\_tuple)]
- **object\_types** (*dict*) – a dictionary of object ID and object type.

**Returns** `igraph.Graph`: An `igraph` graph object containing all the object, spatial and temporal nodes.

**Return type** `igraph.Graph`

`qsrlib_qstag.qstag.get_graphlet_selections` (*episodes, params, object\_types, vis=False*)

This function implements Sridar's validity criteria to select all valid graphlets from an activity graph: see Sridar\_AAAI\_2010 for more details.

**Parameters**

- **episodes** (*list*) – list of episodes, where one episode = [[obj\_list], {QSR dict}, (start, end\_tuple)]
- **params** (*dict*) – a dictionary containing parameters for the generation of the QSTAG. i.e. "min\_rows", "max\_rows", "max\_eps"

**Return list\_of\_graphlets** a list of `iGraph` graphlet objects

**Return type** list

**Return list\_of\_graphlet\_hashes** a list of hashes, relating to the graphlets

**Return type** list



## Module contents

### qsrlib\_ros package

#### Submodules

##### qsrlib\_ros.qsrlib\_ros\_client module

```
class qsrlib_ros.qsrlib_ros_client.QSRLib_ROS_Client (service_node_name='qsr_lib')
    Bases: object
    ROS client of QSRLib.

    make_ros_request_message (qsrlib_request_message)
        Make a QSRLib ROS service request message from standard QSRLib request message.

        Parameters qsrlib_request_message (QSRLib_Request_Message) – The stan-
            dard QSRLib request message.

        Returns The ROS service request message.

        Return type qsr_lib.srv.RequestQSRsRequest

    request_qsr (req)
        Request to compute QSRs.

        Parameters req (qsr_lib.srv.RequestQSRsRequest) – Request message.

        Returns ROS service response.

        Return type qsr_lib.srv.RequestQSRsResponse

    service_topic_names = None
        dict: Topic names of the services.
```

## Module contents

### qsrlib\_utils package

#### Submodules

##### qsrlib\_utils.combinations\_and\_permutations module

```
qsrlib_utils.combinations_and_permutations.possible_pairs (s, mirrors=True)
    Return possible pairs from a set of values.
```

Assume  $s = ['a', 'b']$ . Then return examples for the following calls are:

- `possible_pairs(s)` returns `[('a', 'b'), ('b', 'a')]`
- `possible_pairs(s, mirrors=False)` returns `[('a', 'b')]`

##### Parameters

- **s** (*set or list or tuple*) – Names of the elements from which the pairs will be created.
- **mirrors** (*bool*) – Include mirrors or not.

**Returns** List of pairs as tuples.

**Return type** list of tuples of str

```
qsrlib_utils.combinations_and_permutations.possible_pairs_between_two_lists(s1,
                                                                              s2,
                                                                              mirrors=True)
```

Return possible pairs between the elements of two sets.

Assume  $s1 = ['a', 'b']$  and  $s2 = ['c', 'd']$ . Then return examples for the following calls are:

• `possible_pairs_between_two_lists(s1, s2)` returns `[('a', 'c'), ('a', 'd'), ('b', 'c'), ('b', 'd'), ('c', 'a'), ('c', 'b'), ('d', 'a'), ('d', 'b')]`.

• `possible_pairs_between_two_lists(s1, s2, mirrors=False)` returns `[('a', 'c'), ('a', 'd'), ('b', 'c'), ('b', 'd')]`.

#### Parameters

- **s1** (*set or list or tuple*) – Names of the first elements.
- **s2** (*set or list or tuple*) – Names of the second elements.
- **mirrors** (*bool*) – Include mirrors or not.

**Returns** List of pairs as tuples.

**Return type** list of tuples of str

```
qsrlib_utils.combinations_and_permutations.possible_triplets(s, mirrors=True)
```

Return the possible triplets from the list s.

### qsrlib\_utils.ros\_utils module

```
qsrlib_utils.ros_utils.convert_pythondatetime_to_rostime(pythondatetime)
```

Convert datetime from python format to ROS format.

**Parameters** `pythondatetime` (*datetime*) – Python format datetime.

**Returns** ROS time.

**Return type** `rospy.Time`

### qsrlib\_utils.utils module

## Module contents

## CHAPTER 9

---

### Indices and tables

---

- `genindex`
- `modindex`



### q

qsrlib, 51  
qsrlib\_io, 56  
qsrlib\_io.world\_qsr\_trace, 54  
qsrlib\_io.world\_trace, 51  
qsrlib\_qsr, 66  
qsrlib\_qsr.qsr\_abstractclass, 56  
qsrlib\_qsr.qsr\_arg\_prob\_relations\_distance, 57  
qsrlib\_qsr.qsr\_arg\_relations\_abstractclass, 58  
qsrlib\_qsr.qsr\_arg\_relations\_distance, 58  
qsrlib\_qsr.qsr\_cardinal\_direction, 59  
qsrlib\_qsr.qsr\_dyadic\_abstractclass, 59  
qsrlib\_qsr.qsr\_monadic\_abstractclass, 59  
qsrlib\_qsr.qsr\_moving\_or\_stationary, 60  
qsrlib\_qsr.qsr\_new\_mwe, 60  
qsrlib\_qsr.qsr\_qtc\_b\_simplified, 61  
qsrlib\_qsr.qsr\_qtc\_bc\_simplified, 61  
qsrlib\_qsr.qsr\_qtc\_c\_simplified, 62  
qsrlib\_qsr.qsr\_qtc\_simplified\_abstractclass, 62  
qsrlib\_qsr.qsr\_ra, 63  
qsrlib\_qsr.qsr\_rcc2, 63  
qsrlib\_qsr.qsr\_rcc3\_rectangle\_bounding\_boxes\_2d, 64  
qsrlib\_qsr.qsr\_rcc4, 64  
qsrlib\_qsr.qsr\_rcc5, 65  
qsrlib\_qsr.qsr\_rcc8, 65  
qsrlib\_qsr.qsr\_rcc\_abstractclass, 65  
qsrlib\_qsr.qsr\_tpcc, 66  
qsrlib\_qsr.qsr\_triadic\_abstractclass, 66  
qsrlib\_qstag, 69  
qsrlib\_qstag.qstag, 66  
qsrlib\_ros, 69  
qsrlib\_ros.qsrlib\_ros\_client, 69  
qsrlib\_utils, 70  
qsrlib\_utils.combinations\_and\_permutations, 69  
qsrlib\_utils.ros\_utils, 70



## A

abstract\_graph (qsrlib\_qstag.qstag.Activity\_Graph attribute), 67

abstract\_object\_nodes (qsrlib\_qstag.qstag.Activity\_Graph attribute), 67

Activity\_Graph (class in qsrlib\_qstag.qstag), 66

add\_object\_state() (qsrlib\_io.world\_trace.World\_State method), 52

add\_object\_state() (qsrlib\_io.world\_trace.World\_Trace method), 52

add\_object\_state\_series() (qsrlib\_io.world\_trace.World\_Trace method), 53

add\_object\_track\_from\_list() (qsrlib\_io.world\_trace.World\_Trace method), 53

add\_qsr() (qsrlib\_io.world\_qsr\_trace.World\_QSR\_State method), 54

add\_qsr() (qsrlib\_io.world\_qsr\_trace.World\_QSR\_Trace method), 55

add\_world\_qsr\_state() (qsrlib\_io.world\_qsr\_trace.World\_QSR\_Trace method), 55

all\_possible\_relations (qsrlib\_qsr\_abstractclass.QSR\_Abstractclass attribute), 56

all\_possible\_values (qsrlib\_qsr\_arg\_relations\_abstractclass.QSR\_Arg\_Relations\_Abstractclass attribute), 58

allowed\_value\_types (qsrlib\_qsr\_arg\_prob\_relations\_distance.QSR\_Arg\_Prob\_Relations\_Distance attribute), 58

allowed\_value\_types (qsrlib\_qsr\_arg\_relations\_abstractclass.QSR\_Arg\_Relations\_Abstractclass attribute), 58

allowed\_value\_types (qsrlib\_qsr\_arg\_relations\_distance.QSR\_Arg\_Relations\_Distance attribute), 58

args (qsrlib\_io.world\_trace.Object\_State attribute), 51

## B

between (qsrlib\_io.world\_qsr\_trace.QSR attribute), 54

## C

code\_book (qsrlib\_qstag.qstag.Graphlets attribute), 68

convert\_pythondatetime\_to\_rostime() (in module qsrlib\_utils.ros\_utils), 70

create\_qtc\_string() (qsrlib\_qsr.qsr\_qtc\_simplified\_abstractclass.QSR\_QTC\_Simplified method), 62

## D

description (qsrlib\_io.world\_trace.World\_Trace attribute), 53

## E

episodes (qsrlib\_qstag.qstag.Activity\_Graph attribute), 67

## G

get\_at\_timestamp\_range() (qsrlib\_io.world\_qsr\_trace.World\_QSR\_Trace method), 55

get\_at\_timestamp\_range() (qsrlib\_io.world\_trace.World\_Trace method), 53

get\_for\_objects() (qsrlib\_io.world\_qsr\_trace.World\_QSR\_Trace method), 55

get\_for\_objects() (qsrlib\_io.world\_trace.World\_Trace method), 53

get\_for\_qsr() (qsrlib\_io.world\_qsr\_trace.World\_QSR\_Trace method), 55

get\_graph() (in module qsrlib\_qstag.qstag), 68

get\_graphlet\_selections() (in module qsrlib\_qstag.qstag), 68

get\_last\_state() (qsrlib\_io.world\_qsr\_trace.World\_QSR\_Trace method), 55

get\_last\_state() (qsr-lib.io.world\_trace.World\_Trace method), 54

get\_objects\_types() (qsr-lib.qstag.qstag.Activity\_Graph static method), 67

get\_qsr() (qsr-lib.qsr.qsr\_abstractclass.QSR\_Abstractclass method), 56

get\_sorted\_timestamps() (qsr-lib.io.world\_qsr\_trace.World\_QSR\_Trace method), 56

get\_sorted\_timestamps() (qsr-lib.io.world\_trace.World\_Trace method), 54

Graphlets (class in qsr-lib.qstag.qstag), 68

graphlets (qsr-lib.qstag.qstag.Activity\_Graph attribute), 67

graphlets (qsr-lib.qstag.qstag.Graphlets attribute), 68

## H

histogram (qsr-lib.qstag.qstag.Activity\_Graph attribute), 67

histogram (qsr-lib.qstag.qstag.Graphlets attribute), 68

## K

kwargs (qsr-lib.io.world\_trace.Object\_State attribute), 51

## M

make\_ros\_request\_message() (qsr-lib.ros.qsr-lib\_ros\_client.QSRlib\_ROS\_Client method), 69

make\_world\_qsr\_trace() (qsr-lib.qsr.qsr\_abstractclass.QSR\_Abstractclass method), 57

make\_world\_qsr\_trace() (qsr-lib.qsr.qsr\_dyadic\_abstractclass.QSR\_Dyadic\_1t\_Abstractclass method), 59

make\_world\_qsr\_trace() (qsr-lib.qsr.qsr\_monadic\_abstractclass.QSR\_Monadic\_1t\_Abstractclass method), 59

make\_world\_qsr\_trace() (qsr-lib.qsr.qsr\_qtc\_bc\_simplified.QSR\_QTC\_BC\_Simplified method), 61

make\_world\_qsr\_trace() (qsr-lib.qsr.qsr\_qtc\_simplified\_abstractclass.QSR\_QTC\_Simplified\_Abstractclass method), 62

make\_world\_qsr\_trace() (qsr-lib.qsr.qsr\_triadic\_abstractclass.QSR\_Triadic\_1t\_Abstractclass method), 66

## N

name (qsr-lib.io.world\_trace.Object\_State attribute), 51

## O

object\_nodes (qsr-lib.qstag.qstag.Activity\_Graph attribute), 67

Object\_State (class in qsr-lib.io.world\_trace), 51

objects (qsr-lib.io.world\_trace.World\_State attribute), 52

## P

possible\_pairs() (in module qsr-lib\_utils.combinations\_and\_permutations), 69

possible\_pairs\_between\_two\_lists() (in module qsr-lib\_utils.combinations\_and\_permutations), 70

possible\_triplets() (in module qsr-lib\_utils.combinations\_and\_permutations), 70

put\_empty\_world\_qsr\_state() (qsr-lib.io.world\_qsr\_trace.World\_QSR\_Trace method), 56

## Q

QSR (class in qsr-lib.io.world\_qsr\_trace), 54

qsr (qsr-lib.io.world\_qsr\_trace.QSR attribute), 54

QSR\_Abstractclass (class in qsr-lib.qsr.qsr\_abstractclass), 56

QSR\_Arg\_Prob\_Relations\_Distance (class in qsr-lib.qsr.qsr\_arg\_prob\_relations\_distance), 57

QSR\_Arg\_Relations\_Abstractclass (class in qsr-lib.qsr.qsr\_arg\_relations\_abstractclass), 58

QSR\_Arg\_Relations\_Distance (class in qsr-lib.qsr.qsr\_arg\_relations\_distance), 58

QSR\_Cardinal\_Direction (class in qsr-lib.qsr.qsr\_cardinal\_direction), 59

QSR\_Dyadic\_1t\_Abstractclass (class in qsr-lib.qsr.qsr\_dyadic\_abstractclass), 59

QSR\_Dyadic\_Abstractclass (class in qsr-lib.qsr.qsr\_dyadic\_abstractclass), 59

QSR\_Monadic\_1t\_Abstractclass (class in qsr-lib.qsr.qsr\_monadic\_abstractclass), 59

QSR\_Monadic\_Abstractclass (class in qsr-lib.qsr.qsr\_monadic\_abstractclass), 60

QSR\_Moving\_or\_Stationary (class in qsr-lib.qsr.qsr\_moving\_or\_stationary), 60

QSR\_QTC\_Simplified\_Abstractclass (class in qsr-lib.qsr.qsr\_new\_mwe), 60

QSR\_QTC\_B\_Simplified (class in qsr-lib.qsr.qsr\_qtc\_b\_simplified), 61

QSR\_QTC\_BC\_Simplified (class in qsr-lib.qsr.qsr\_qtc\_bc\_simplified), 61

QSR\_QTC\_C\_Simplified (class in qsr-lib.qsr.qsr\_qtc\_c\_simplified), 62

QSR\_QTC\_Simplified\_Abstractclass (class in qsr-lib.qsr.qsr\_qtc\_simplified\_abstractclass), 62

QSR\_RA (class in qsr-lib.qsr.qsr\_ra), 63

QSR\_RCC2 (class in qsr-lib.qsr.qsr\_rcc2), 63



QSR\_RCC3\_Rectangle\_Bounding\_Boxes\_2D (class in qsr-lib\_qsr-qsr\_rcc3\_rectangle\_bounding\_boxes\_2d), 64

QSR\_RCC4 (class in qsr-lib\_qsr-qsr\_rcc4), 64

QSR\_RCC5 (class in qsr-lib\_qsr-qsr\_rcc5), 65

QSR\_RCC8 (class in qsr-lib\_qsr-qsr\_rcc8), 65

QSR\_RCC\_Abstractclass (class in qsr-lib\_qsr-qsr\_rcc\_abstractclass), 65

qsr\_relations\_and\_values (qsr-lib\_qsr-qsr\_arg\_relations\_abstractclass.QSR\_Arg\_Relations\_Abstractclass attribute), 58

QSR\_TPCC (class in qsr-lib\_qsr-qsr\_tpcc), 66

QSR\_Triadic\_1t\_Abstractclass (class in qsr-lib\_qsr-qsr\_triadic\_abstractclass), 66

QSR\_Triadic\_Abstractclass (class in qsr-lib\_qsr-qsr\_triadic\_abstractclass), 66

qsr\_type (qsr-lib\_io.world\_qsr\_trace.World\_QSR\_Trace attribute), 56

qsr-lib (module), 51

qsr-lib\_io (module), 56

qsr-lib\_io.world\_qsr\_trace (module), 54

qsr-lib\_io.world\_trace (module), 51

qsr-lib\_qsr-qsr (module), 66

qsr-lib\_qsr-qsr\_abstractclass (module), 56

qsr-lib\_qsr-qsr\_arg\_prob\_relations\_distance (module), 57

qsr-lib\_qsr-qsr\_arg\_relations\_abstractclass (module), 58

qsr-lib\_qsr-qsr\_arg\_relations\_distance (module), 58

qsr-lib\_qsr-qsr\_cardinal\_direction (module), 59

qsr-lib\_qsr-qsr\_dyadic\_abstractclass (module), 59

qsr-lib\_qsr-qsr\_monadic\_abstractclass (module), 59

qsr-lib\_qsr-qsr\_moving\_or\_stationary (module), 60

qsr-lib\_qsr-qsr\_new\_mwe (module), 60

qsr-lib\_qsr-qsr\_qtc\_b\_simplified (module), 61

qsr-lib\_qsr-qsr\_qtc\_bc\_simplified (module), 61

qsr-lib\_qsr-qsr\_qtc\_c\_simplified (module), 62

qsr-lib\_qsr-qsr\_qtc\_simplified\_abstractclass (module), 62

qsr-lib\_qsr-qsr\_ra (module), 63

qsr-lib\_qsr-qsr\_rcc2 (module), 63

qsr-lib\_qsr-qsr\_rcc3\_rectangle\_bounding\_boxes\_2d (module), 64

qsr-lib\_qsr-qsr\_rcc4 (module), 64

qsr-lib\_qsr-qsr\_rcc5 (module), 65

qsr-lib\_qsr-qsr\_rcc8 (module), 65

qsr-lib\_qsr-qsr\_rcc\_abstractclass (module), 65

qsr-lib\_qsr-qsr\_tpcc (module), 66

qsr-lib\_qsr-qsr\_triadic\_abstractclass (module), 66

qsr-lib\_qstag (module), 69

qsr-lib\_qstag.qstag (module), 66

qsr-lib\_ros (module), 69

qsr-lib\_ros.qsr-lib\_ros\_client (module), 69

QSRlib\_ROS\_Client (class in qsr-lib\_ros.qsr-lib\_ros\_client), 69

qsr-lib\_utils (module), 70

qsr-lib\_utils.combinations\_and\_permutations (module), 69

qsr-lib\_utils.ros\_utils (module), 70

qsr-qsr (qsr-lib\_io.world\_qsr\_trace.World\_QSR\_State attribute), 54

qtc\_to\_output\_format() (qsr-lib\_qsr-qsr\_qtc\_b\_simplified.QSR\_QTC\_B\_Simplified method), 61

qtc\_to\_output\_format() (qsr-lib\_qsr-qsr\_qtc\_bc\_simplified.QSR\_QTC\_BC\_Simplified method), 62

qtc\_to\_output\_format() (qsr-lib\_qsr-qsr\_qtc\_c\_simplified.QSR\_QTC\_C\_Simplified method), 62

qtc\_to\_output\_format() (qsr-lib\_qsr-qsr\_qtc\_simplified\_abstractclass.QSR\_QTC\_Simplified method), 63

qtc\_type (qsr-lib\_qsr-qsr\_qtc\_b\_simplified.QSR\_QTC\_B\_Simplified attribute), 61

qtc\_type (qsr-lib\_qsr-qsr\_qtc\_bc\_simplified.QSR\_QTC\_BC\_Simplified attribute), 62

qtc\_type (qsr-lib\_qsr-qsr\_qtc\_c\_simplified.QSR\_QTC\_C\_Simplified attribute), 62

qtc\_type (qsr-lib\_qsr-qsr\_qtc\_simplified\_abstractclass.QSR\_QTC\_Simplified attribute), 63

QTCEException, 63

## R

request\_qsr-qsr() (qsr-lib\_ros.qsr-lib\_ros\_client.QSRlib\_ROS\_Client method), 69

return\_all\_possible\_state\_combinations() (qsr-lib\_qsr-qsr\_qtc\_simplified\_abstractclass.QSR\_QTC\_Simplified method), 63

return\_bounding\_box\_2d() (qsr-lib\_io.world\_trace.Object\_State method), 51

rotation (qsr-lib\_io.world\_trace.Object\_State attribute), 52

## S

service\_topic\_names (qsr-lib\_ros.qsr-lib\_ros\_client.QSRlib\_ROS\_Client attribute), 69

spatial\_nodes (qsr-lib\_qstag.qstag.Activity\_Graph attribute), 67

spatial\_obj\_edges (qsr-lib\_qstag.qstag.Activity\_Graph attribute), 67

## T

temp\_spatial\_edges (qsr-lib\_qstag.qstag.Activity\_Graph attribute), 68

temporal\_nodes (qsr-lib\_qstag.qstag.Activity\_Graph attribute), 68

timestamp (qsr-lib\_io.world\_qsr\_trace.QSR attribute), 54

timestamp (qsrlib\_io.world\_qsr\_trace.World\_QSR\_State attribute), [54](#)

timestamp (qsrlib\_io.world\_trace.Object\_State attribute), [52](#)

timestamp (qsrlib\_io.world\_trace.World\_State attribute), [52](#)

trace (qsrlib\_io.world\_qsr\_trace.World\_QSR\_Trace attribute), [56](#)

trace (qsrlib\_io.world\_trace.World\_Trace attribute), [54](#)

type (qsrlib\_io.world\_qsr\_trace.QSR attribute), [54](#)

## U

unique\_id (qsrlib\_qsr.qsr\_abstractclass.QSR\_Abstractclass attribute), [57](#)

## V

value\_sort\_key (qsrlib\_qsr.qsr\_arg\_prob\_relations\_distance.QSR\_Arg\_Prob\_Relations\_Distance attribute), [58](#)

value\_sort\_key (qsrlib\_qsr.qsr\_arg\_relations\_abstractclass.QSR\_Arg\_Relations\_Abstractclass attribute), [58](#)

value\_sort\_key (qsrlib\_qsr.qsr\_arg\_relations\_distance.QSR\_Arg\_Relations\_Distance attribute), [58](#)

## W

World\_QSR\_State (class in qsrlib\_io.world\_qsr\_trace), [54](#)

World\_QSR\_Trace (class in qsrlib\_io.world\_qsr\_trace), [54](#)

World\_State (class in qsrlib\_io.world\_trace), [52](#)

World\_Trace (class in qsrlib\_io.world\_trace), [52](#)

## X

x (qsrlib\_io.world\_trace.Object\_State attribute), [52](#)

xsize (qsrlib\_io.world\_trace.Object\_State attribute), [52](#)

## Y

y (qsrlib\_io.world\_trace.Object\_State attribute), [52](#)

ysize (qsrlib\_io.world\_trace.Object\_State attribute), [52](#)

## Z

z (qsrlib\_io.world\_trace.Object\_State attribute), [52](#)

zsize (qsrlib\_io.world\_trace.Object\_State attribute), [52](#)